# TISION BINDERV ALBERTVILLE, AL 35950 The Vidette and Belmont News

OFFICIAL LEGAL NEWSPAPERS OF TISHOMINGO COUNTY The One Newspaper In The World Most Interested In This Area

ONE HUNDRED AND SEVEN YEARS

IUKA, TISHOMINGO COUNTY, MISSISSIPPI

**THURSDAY, APRIL 18, 1990 NO. 45** 



# **Eugene Bishop Named Director Of Yellow Creek State Port**

Governor Ray Mabus announced he selection of Eugene Bishop is the new director of the Yellow creek State Inland Port Authority. Bishop, who was selected from more than 100 applicants, will assume the director's position immediately.

"Mr. Bishop's extensive experience in the Yellow Creek area will be very beneficial in marketing the Port and its industrial park, helping to bring more jobs to northeast Mississippi," said Governor Mabus.

"Mr. Bishop is a trained engineer and was heavily involved in the development of the former TVA Yellow Creek Nuclear Power Plant," said Carlos Ginn, chairman of the Yellow Creek State Inland Port Authority. "His experience with this region will be very valuable as he seeks to attract new business to the impact on the Yellow Creek Port and the Waterway."

An agency of the State of Mississippi, Yellow Creek State Inland Port Authority, one of two state-owned ports, is administered by the Mississippi Department of Economic and Community Development. The Authority operates the barge-rail-truck terminal at Yellow Creek and is developing a 190-acre industrial park with barge access adjacent to the port.

Bishop received an associate of arts degree from Itawamba Community College in 1965. He received a bachelor of science degree in civil engineering from Mississippi State University in 1967 and has taken courses toward a master's degree in engineering management at the University of Tennessee. Bishop is a Mississippi native, currently residing

## **During Our Election Year Special** Save \$3.00!

The Tishomingo County News will offer a special Election Year Sale beginning this week.

Because of the recent large increase in mailing postage rates, we are forced to raise our subscription rate to \$12.00 for Tishomingo and the adjoining counties.

For a limited time only, the News will be available for a low rate of \$9.00 for one year. A two-year subscription will be offered at \$16.00, which reflects a savings of \$8.00.

Either new subscribers or those renewing their subscriptions may take advantage of this special savings. You may purchase a subscription for either one or two years.

Those counties included in the special subscription savings area are: Tishomingo, Alcorn, Prentiss, and Itawamba in Mississippi; Colbert and Franklin counties in Alabama; and Hardin County in Tennessee.

Clip and mail in the coupon on this page, or come by the News office to take advantage of this limited offer. You do not have to have the coupon with you to subscribe or renew.

# **March Of Dimes** "Mother's March"

More than 250,000 babies each year are born with birth defects. Just as many are born weighing less than 5.5 pounds. Known as low birthweight, this condition significantly increases the risk that the baby will die before it is one month old. And each year, 40,000 babies die before their first birthdays.

Through its campaign for Healthier Babies, the March of Dimes is educating prospective parents, legislators, government officials, and the health community about the problem, to ensure that more babies can be born healthy.

The March of Dimes "Mother's March" collections will be this weekend, on Saturday and Sunday. The 20th Century Club has sponsored the collections for the past 10 years, and has received good cooperation from both workers and contributors.

Shelia Wright, Andrea Bonds, Caterine Underwood, Sue Borden, Ouida Bolton, Teresa Timbes, Becky Dobbs, Marie Philbin, Laurin Nunley, Nancy Brown, Grace Long, Myra Par-Loretta Pardue, Teresa due. Strickland, Joyce Brumley, Maxine Wade, Carolyn Dilworth, Dorothy Hayes, Joy Kitchens, Linda Lambert, Vickie Bullard, Mary Nell South, Nancy Beard, Janice Cutshall, Janice Ervin,Jonnie Bonds, Mrs. George Clyton, Virginia Dean, Mary Bonds, Teresa Lomenick, Betty Wilemon, Linda Whitaker, Mrs. Lynn Stanford, Patricia & Nicole, Ann Bishop, Nena Jones, Doris Lee Rhodes, Nancy Daugherty and Christine Mercer.

## **B'ville** Alumni **Ballgame April 20**

# **Supervisors Propose County Water District**

The Tishomingo County Board of Supervisors is working toward the incorporation of a new county water district to serve areas not currently under the jurisdiction of a water district.

The new district will be countywide and targeted to provide water to those "dry spots" not covered by the 16-18 rural water associations now operating within the county, said Nick Phillips, attorney for the supervisors.

State law does not permit the incorporation of an area already served by a water association or district, Phillips said.

There are over 30 parcels of land included in the proposed boundaries of the new Tishomingo County Water District.

The areas are both large and small, with some overlapping, and others are isolated pockets of the county, Phillips said.

consulting The county's engineering firm, Cook-Coggins of Tupelo, assisted in identifying those areas to be included in the new district, he said.

A public hearing is scheduled for May 1 at which any parties concerned are invited to express their opinions on the proposed incorporation.

The Board is also in the process of forming a new sewer district to serve property in the northwest corner of the county.

Sewer District Phase I is proposed to serve the NASA advanced solid rocket motor facility, the Coleman Park area, and residential development occurring near Pickwick Lake, Phillips said.

The supervisors have been consulting with the Public Service Commission to comply with requirements and regulations for the district. In addition, an operating agreement was signed with E.O.S. of Birmingham, AL, a subsidiary of RUST International, to provide technical services in implementing the water district, Phillips said.

A hearing for public input on the district is set for May 7 at the Tishomingo County Courthouse.

# **Development Foundation Membership Drive Begins**

The Tishomingo County Development Foundation is progressing with the annual membership drive, and would like to encourage anyone interested in membership to take this opportunity to become a member. The Tishomingo County Development Foundation works to make Tishomingo County a prime area for industrial and business development and seeks to further advancement of all areas of development in the coun-

The Development Foundation is

currently working with a number of companies in the area either in expanding business or bringing new businesses into Tishomingo County.

Membership can be either individual or business related. The rates for membership are:\$25.00 for an individual or \$50.00 for a small business (10 employees or less).

You may secure additional information by calling 423-9933, or you may join the Tishomingo County **Development Foundation by sending** your check today.

port and to market the industrial park.'

Bishop, 46, previously worked for Atlantic Research Corporation, which provided research services to the Hercules/Atlantic proposal for MASA's Advanced Solid Rocket Motor ASRM) plant which was awarded in April 1989 to Lockheed/Aerojet. Prior that he served in several positions with the Tennessee Valley Authority a developing the former Yellow Creek Nuclear Plant.

"Mr. Bishop's management and narketing skills will be valuable issets to the port with the location of he NASA facility on the Tennesseembigbee Waterway," said J. Mac folladay, director of the Mississippi Department of Economic and Com-Nunity Development.

"The waterway played an important ole in NASA's decision to locate in Mississippi and the ASRM plant and elated companies will have a major

in luka.

Bishop is married to the former Ann Rhodes of luka, and they have one daughter, Heather.

## **IES PTA Fish Fry**

The luka Elementary School fish fry and awards night is scheduled for tonight, Thursday, April 18. The event will begin at 5:30 p.m. in the IES cafeteria. Meals are 7th grade and up \$5, Grade 1.6 \$3, K and under free. Takeouts will be available.

#### 5K Fun Run

The second annual Heritage Day 5K Fun Run will be Saturday, April 27, 1991. The race begins at 8:30 a.m. sharp at Mineral Springs Park, and pre-registration is requested. For information, contact First American National Bank, race sponsor, 423-3858 or 423-1445.

More volunteers are needed.

Those women who have been assigned areas are as follows: Wynona White, Willadeen Thorne, Mrs. W.A. Stewart, Cheryl Clark, Carolyn Underwood, Lynn Stanford Rosemary Cross, Zelma Ramsey, Ailene Smith, Joyce Borden, Mrs. Paul Harris, Mildred Hill, Gerladine McGill, Charlene Bates, Irene Hall, Joanne Hinton, Lydia Brown, Bobbie White, Ora Lee McManus, Jeanette Mann, Cindy Nelson, Ava Wimbish, Ellen Green, Norma Bridges, Geray Pickle, Zenobia Oaks, Debbie Bowling, Nell Byram, Jewel Starkey, Betty Bailey, Fredda Sanderson, Jewel Pruitt, Arra Belle Jourdan, Nora D. Welch, Zelma Higdon, Barbara Russell.

Rhonda Wade Frankie Speece, Winford Johnson, Jeanette Crane, Cindy Pharr, Carolyn Wilbanks, Thresa Dexter, Dianne Rogers, Paulette Mobley, Jewel Kitchens,

The Burnsville Alumni Basketball Game will be Saturday, April 20, 1991, at 6:00 p.m. at the new gym. Admission is \$2.00 per person--all ages. All proceeds will go to the P.T.A. Refreshments will be available.

ATTENTION PLAYERS: If you played from 1969 down, be at gym by 5:00 p.m., you will play at 6:00 p.m. Contact Tommy Bonds at 423-9582. Wear solid white shirt.

If you played from 1970 - 1974, be at gym by 5:00 p.m., you will play at 6:00 p.m. Contact Tommy Odom at 427-8464. Wear solid color shirt.

If you played from 1975 - 1979, be at gym by 6:00 p.m., you will play at 7:00 p.m. Contact Danny Bullard at 423-5646. Wear solid white shirt.

If you played from 1980 -1991, be at gym by 6:00 p.m., you will play at 7:00 p.m. Contact Eddie Henderson at 427-9767. Wear solid color shirt.

For Tish. County Schools

**Kindergarten Registration** 

Registration for all kindergarten and new first grade students attending Tishomingo County Schools during the 1991-92 school year will be held Friday, April 26, 1991, at each of the elementary schools from 8:00 a.m. until 3:00 p.m., or during regular school hours.

According to state law, a student must be five years of age on or before September 1 to enter kindergarten and a student entering first grade must be six years of age on or before September 1.

This year's kindergarten class will not attend school on that date. The present kindergarten class will not pre-register for first grade since they are already enrolled.

A child entering Tishomingo County Schools this fall must have a certified copy of his/her birth certificate and a Certificate of Immunization, which can be obtained from the Health Department or local physician. Parents do not need these two certificates to pre-register their children; however, the forms must be submitted to the school before the child can begin in the fall. They must also have a Social Security number.

If for any reason a child cannot be registered at the given time, please contact the elementary school in your district.

This applies to Belmont, Burnsville, and Tishomingo Schools.

**Make Plans To Attend Heritage Day** April 27th

**ELECTION YEAR SPECIAL!** 1.Year For \$9.00 **Starts Today!** COUPON Subscribe For I.Year Subscribe \$3.00! The Tishomingo County News will offer a special Election Editor, Tishomingo County News P. O. Box 70 Year Sale beginning this week. luka, Mississippi 38852 Because of the recent large increase in mailing postage rates, we are forced to raise our subscription rate to \$12.00 I wish to take advantage of this special. for Tishomingo and the adjoining counties. For a limited time only, the News will be available for a low rate of \$9.00 for one year. A two-year subscription will be I enclose \$------ for which enter my offered at \$16.00, which reflects a savings of \$8.00. Either new subscribers or those renewing their subscripsubscription for \_\_\_\_\_ years. tions may take advantage of this special savings. You may 2.Years For \$16.00 purchase a subscription for either one or two years. Those counties included in the special subscription Name\_ savings area are: Tishomingo, Alcorn, Prentiss, and Itawamba in Mississippi; Colbert and Franklin counties in Alabama; Address\_ and Hardin County in Tennessee. Clip and mail in the coupon on this page, or come by City\_\_\_\_State\_\_\_\_ -Zipthe News office to take advantage of this limited offer. You do not have to have the coupon with you to subscribe or () Renewal () New Subscription renew. Clip and mail in coupon. You do not have to have coupon with you Subscribe For 2 Years in person to subscribe.

Save \$8.00!

Limited Time Only!

91

## Page 2 Thursday, April 18, 1991

#### POLITICAL ANNOUNCEMENTS

The Tishomingo County News, a legal publication in Tishomingo County, Mississippi is hereby authorized to publish the announcements of the candidates in the preferential primary for the offices under, which their names are listed below. The News urges each elector to give these candidates their conscientious consideration before casting their vote in the preferential primary.

STATE REPRESENTATIVE **District 1** Harvey T. Benderman


> SHERIFF **Rick Cornelison**

CHANCERY COURT CLERK Hayden Ables

This is a paid announcement, which is intended as a public service for the voters of Tishom County. This listing is not intended to suggest of imply that these are the only candidates for thes

## Attention **Candidates!**

If You Would Like **Your Name Added To This List Please Contact** The News Office at 423-3666 **For Details** 





Dr. Stephen Blair, D.M.D. THE PORCELAIN BRIDGE The porcelain bridge is a emented replacement tor

GROUP ATTENDS AREA EXTENSION COUNCIL HOMEMAKERS MEETING ... Tishomingo County Extension Homemakers attending the Area Extension Homemakers Council meeting in Tupelo on Thursday, April 4th, include: front row, left to right, Mrs. Ophelia Ray, Friendship Extension Homemakers Club; Mrs. Ruth Extension Tishomingo Gatlin,

Montez Homemakers Club; Mrs. Extension Midway Bryant, Homemakers Club; Mrs. Kim Smith, Tishomingo Extension Homemakers Club; Mrs. Sybil Hodges, Midway Extension Homemakers Club; and Mrs. Jean Starkey, Tishomingo Extension Homemakers Club. Back row, left to right: Mrs. Jimmie Hampton, Eastport Extension Homemakers Club; Ms.

Neilie R. Horton, Extension Home Economist; and Mrs. Mary Sue Extension Sunshine Wright, Homemakers Club. Attending but not present for picture were: Mrs. Rachel Extension Dennis Gould, Homemakers Club; Mrs. Wynelle Extension Dennis Young, Homemakers Club; Mrs. Ruby Sartain, Dennis Extension HomeMakers Club; and Mrs. Myrtie Byram, Dennis Extension Homemakers Club.

that could save you a bundle by keeping your house in good shape.

Home maintenance can give returns on your home improvement dollar. Start with your windows. Go from one to another and open and close them. Lock and Unlock them. If you find one stuck, make a note of it. That can be chore. afternoon's tomorrow Examine all the panes. If you find one cracked or broken, you're already losing money: you are paying for heat and air-conditioning that is seeping outside.

Check the weatherstripping on the windows and doors. There is no bigger money-waster than a poorly weatherstripped door. If you have a door that wants to stick when you tug on it, make a note to fix it. It is not going to disappear. The problems will just get worse. Twist those doorknobs too.

When was the last time you really paid your wiring some attention? Do so now. Walk around the house and flip lights on and off. This is a good time to look in on lightbulbs too. Test all electrical outlets. Be sure to check plugs and wires on items hooked into them. Do not forget exhaust fans in the kitchen and bathroom, and your attic fan. Listen for little squeaks. They can become big ones.

While you are working with things electrical, walk to the front door and press the doorbell. No doorbell. Then go ahead and knock the knocker. They can rust, stick or develop squeaks.

Plumging problems can cost a small fortune if you let them get out of hand. Things to look for leaking faucets or shower heads, leaks or rusted pipes in the basement and clogged or slow moving drains. Flush each toilet, if the valve doesn't shut tightly, it's costing you money. Do not stop there. Test all the water shutoff valves under the sinks and the main line valve.

# Tishomingo County News - Vidette - Belmont News

windows. Even gutters and drains. Write down any problems and make a schedule for repairs.

Call you county extension office for money-saving home repair ideas.

SELMA BOSTICK'S OLD-FASHIONED CHICKEN PIE 1 large fryer, cut up 3 tsp. salt **Black** pepper

Cook chicken until tender. Remove from bone, if preferred. Place 1/2 of chicken broth in bottom of baking dish. Have plenty of broth. Roll 1/2 of pastry on floured board; cut in strips and drop small pieces in broth, enough to cover chicken. Add

remainder of chicken and broth. Add margarine evenly to each layer. Add pepper each time. Roll remainder o pastry to cover top. Place in oven bake at 350° for 1 hour.

PASTRY: 3 c. flour 1/2 tsp. salt 1 c. shortening 1 egg

Mix flour and shortening well, Bea egg. Add enough water to make cup. Add this with salt to flour mix ture. Do not overwork.



convenience and comfort of ACUVUP Disposable Contact Lenses. Come in for an eye exam. If ACUVUE is right for you, we'll give you a free trial pair.

ACUVUE\* The First Disposable Contact Lens Jehmen Jehmen

## DR. JACK HORA AND ASSOCIATES

711 Hwy. 25 South (next to Piggly Wiggly Laundermat) luka For Appointment: 423-3580 **Call Monday or Thursday** or toll free dial 1-286-6171

The Edmondson's Medical Specialties, Inc.

1606 Paul Edmondson Dr.

Iuka, MS

announces the association of

Shelby C. Reid, M.D.

with the clinic

specializing in family practice and

internal medicine

For appointments call 423-1940 between the hours of 9 a.m. and 5 p.m. Monday thru Friday

## **WILLIAMS PEST CONTROL &** INSULATION COMPANY



1991 Area Fashion Revue Winner - - Mrs. Kim Smith, member of Tishomingo Extension Homemakers Club, won third place in the sportswear division at the Area Fashion Revue, which was staged on Thursday, April 4th, in Tupelo.

## **Chatting With Your Home Economist**

#### By: Nellie R. Horton

"CLEAN-UP TISHOMINGO" Many Tishomingo Countains have been busy in the past few weeks doing "spring clean-up" of their yard. home and other public places. Tishomingo County is one of the

most beautiful spots in the state with the Dogwood trees in bloom, as well as other blooming plants. Let me encourage you, if you haven't cleaned your yard and other public areas, to do so soon.

luka will be celebrating "Heritage Day" April 26, 27 and 28. We want our entire county to look especially beautiful for this occasion.

missing teeth and esthetically restores fastening teeth that have been disfigured by decay, breakage, abrasion, imperfect development or discoloration.

It is used to help provide proper function and esthetic beauty as well as arch stability and to help protect the remaining teeth from traumatic forces.

The abutment teeth are the teeth to which a fixed bridge is attached. The porcelain veneer crowns are the restorations which fasten the porcelain bridge to the abutment teeth.

The pontic area is the portion of the bridge which actually replaces the missing tooth. The pontic is fastened to the abutment porcelain veneer crowns with metal connectors and provides a strong metal substructure.

To summarize, the porcelain bridge serves the following purposes: replaces missing teeth, helps balance a normal bite, helps prevent unnatural stress on the dental ridge, prevents overeruption of opposing teeth, prevents drift and tilt of adjacent teeth, helps prevent formation of decay in abnormal areas, helps retard onset of periodontal disease (bone destruction).

Even though the porcelain bridge is considered by dentists to be the finest dentistry available, it must still be considered reparative nature. It must have in meticulous home care.

> 122 W. Front St. luka, MS 423-3008

#### **TISHOMINGO COUNTY NEWS** VIDETTE and BELMONT NEWS Phone 423-3666 (USPS 631680) John H. Biggs, Editor & Publisher

Published Thursday by The Tishomingo County News, Inc. Serving the people of Tishomingo and adjoining counties for more than 100 years. Publication office 120 West Front Street, P.O. Box 70, luka, MS 38852-0070. Entered at the Post Office as mail matter of the Second Class. Second Class postage paid at luka, Mississippi. Zip Code 38852. Post Master send address changes to The Tishomingo County News, P.O. Box 70, luka, Mississippi 38852.

**Mail Rates Tishomingo and Adjoining Counties** \$12.00 per year Other Areas \$20.00 per year



- 6 models to choose from perfect for every garden!
- · Rear-tine, powered wheels for ease-of-operation.
- Bust sod, make seedbeds, cultivate, build rich



601-286-5169

GIVE YOUR HOUSE A CHECK-UP Two things are about to save you some money -- maybe big money: this article and your own good sense.

Clip this article and carry it with you around the house. Let it serve as a guide to spring home maintenance

3733(A)#

**DR. PHILLIP GRAY** 

Eye Strain In Children

youngster is straining his or her

eyes to read. Does your child

complain about his eyes being

tired. This might be a simple case

of eyestrain or there may be a

vision problem that needs correc-

ting. Sometimes children develop

studying, reading, or television

viewing because they are not as

physically active as they should

be. Playtime and other physical

activities are important for the

health of his eyes as well as the

rest of his body. However, if

eyestrain persists even when the

child is physically active, you may

want to have his eyes examined by

your eye doctor to see if there is a

Many children who have eye problems are not aware of it, or

they may not want to complain

about it. If one eye is causing

problems, they may begin to

depend more on the good eye for

their vision. That may solve the

problem as far as they're concer-

ned, but it may make the vision

problem in the faulty eye more dif-

ficult to correct. The sooner they

have their eyes examined the bet-

Dr. Phillip Gray

105 S. Fulton St., luka

Phone 423-3785

from incessant

eyestrain

vision problem.

ter

Have you noticed that your

**OPTOMETRIST** 

Now that you have the idea follow this checklist:


Fireplace. Does the damper open easily and close securely?

Walls. Scars? Scuffs? Cracks? Chipped paint or plaster. Pay special attention around windows. Sunshine can bake the paint on windowsills. Ceilings. Inspect them like the walls.

Stairs. Squeaks? Loose steps? Is the handrail firm?

Furnace and air conditioner. Look for leaks. Test motors and change the filter. You are not finished vet.

Climb into the attic. Look for leaks. Check insulation. Now go outdoors. Examine wall, chimney, doors,



# **Bishop's Barbecue Pork**



available in all **Supermarkets** throughout **Tishoming**<sup>0</sup> County We Ship

Nationwide U.P.S.

> Satisfaction Guaranteed

Look In Your Supermarket Today For Bishop's Barbecue Pork!

# Hickory Cooked On L. O. Bishop's Farm in Bishop, Alabama Rt. 2 Box 156 - Cherokee, Ala. \*\* Phone 205-360-2204



# **Pruitt - Hill Nuptials** Exchanged March 30th

ghonda Dee Pruitt and Michael Ray nice wedding gifts. They would like to m 30, 1991.

Rhonda became Mrs. Michael Hill ablissful outdoor spring ceremony midst the scenic beauty of the Ishomingo State Park.

The ceremony was performed by and Perry Murphy with Tim Harris erving as Michaels Best Man. Miss sonya Crabb served as Maid of Honor. Rhonda was escorted and to Michael by her twin brother Robin Pruitt.

The wedding colors of mauve and white accented the beauty of nature. and were carried into the Lodge where a reception was held. A ticious white wedding cake teautifully decorated with mauve tose buds and trimmed with green eaves, was served along with mauve punch, nuts, and mints.

Rhonda is the daughter of Linda Pruitt of luka, and Roger Pruitt of Irezvent, Tn. She is the Grandaughter of Vester and Mavious Pruitt and Geraldine Paden, all of

Michael is the son of Ray and Kathy Hill of Tishomingo. He is the grandson of Mrs. Cora Hill of shomingo and Mrs. Stella Higgins of Red Bay, Al.

The couple makes their home in lishomingo. Michael and Rhonda recieved many



were united in marriage at 2 take this opportunity to extend their dock, on Saturday afternoon, Mar- sincere appreciation to their friends and relatives for their thoughtfulness and generosity.

#### "Secretary Of The Year"

The Hamilton-Ryker Companies of Corinth and luka and WWKA, WZ103, of Tupelo are sponsoring a "Secretary of the Year" Contest for all secretaries in their service area, which includes all of Northeast Mississippi and adjacent areas of Tennessee and Alabama. Among the prizes the winner will receive is a 3 day, 2 nights vacation in luxurious accommodations at the Crowne Plaza in Memphis, as well as tickets to the Catherine the great Exhibit at Cook Convention Center. The Hamilton-Ryker Company will provide a temporary secretary for the winning secretary's supervisor when she takes her trip to Memphis.

Segretaries are to be nominated for the honor of "Secretary of the Year" through a letter describing their attributes. Supervisors of secretaries are urged to submit their letters of nomination by mail or fax to KZ103. Deadline for entries is noon on April 23, 1991. The winning secretary will be announced on April 24. The contest is being held in conjunction with National Secretaries Week

Looking for formal wear



# Alsup - South Plan April 20th Wedding

Mr. and Mrs. Wayne Alsup of luka, are proud to announce the engagement and forthcoming marriage of their daughter, Crystal Alsup, to Adam South, son of Mr. and Mrs. Dwight South of Paden.

The bride-elect is the granddaughter of Ms. Ann Smith of luka and Mr. Lewis Alsup of Ripley, and Ms. Earline Hester of Allsboro, Al., and the late Mr. Raymond Hester.

Crystal is a 1988 graduate of Tishomingo High School, and is employed at Angelica Uniform, Corp. in Tishomingo.

#### **Piney Grove Beach To Open** Friday, May 3, 1991

The Corps of Engineers will be opening Piney Grove Beach for the summer recreation season on Friday, May 3, 1991. Old Bridge Beach will also be opening on this date, but will not be open for the entire recreation season due to upcoming construction for improvements to this area. Old Bridge Beach is currently scheduled to close for this construction on July 8, 1991, after the 4th of July weekend.

Please observe and obey posted regulations at our beaches, including no glass containers or pets on the beach or in the water. Alcoholic beverages are prohibited at the beach and in all the Bay Springs Lake recreation areas. Your cooperation will help us maintain a safer and more enjoyable environment for you, your ramily and your friends

The bride-groom is the grandson of Ms. Raville South and the late Mr. Albert South of Paden, and Mr. and Mrs. Cletus Holt of Tishomingo.

Tishomingo High School, and is employed at National Apparel, Inc. in Belmont

vows on April 20th at 5:00 p.m. at the Tishomingo Baptist Church in Tishomingo. A reception will be held following the ceremony in the fellowship hall of the church. All friends and relatives of the couple are cordially invited to attend.

#### **Annual Floyd Reunion**

Descendants of the late James Franklin "Frank" and Rachel Perry Floyd will gather at the Tishomingo State Park Lodge, May 4, 1991, for their annual family reunion. Blanche Floyd Counce, who is 95, is the only direct living child of the Floyds, and plans to be there. So, please remember this date and all of you cousins and friends of the family get your food ready and be there for a great time of fellowship, eating, and picture taking that day.

#### Thursday, April 18, 1991 Page 3

#### **Treasure Hunt**

The luka Chamber of Commerce is sponsoring a Treasure Hunt to help celebrate Heritage Day "91" The treasure is a fun filled paid trip

to Gatlinburg, TN for two.

The trip will include lodging in one of Gatlinburgs fine hotels, tickets to "Dollywood", a \$25.00 gift certificate to the Applewood Farm House, and a gift certificate to the Log Cabin Pancake House.

Travel partners of luka is putting this trip together, to participate in this event. You are asked to pick up clues at "Sports Plus" to start you off

You must unscramble the clues and visit each of the places required.

You will be given a receipt from each place showing that you have been there. After you have all of your receipts, you must take them to travel Partners and put your name in the drawing box. Only those who have collected all of the receipts and put their name in the box will be eligible for the drawing.

The Drawing will take place at Jaybird Park on Friday night before Heritage Day, at the Square Dance at approx. 8:00 p.m.

The clues will be ready and waiting for you at "Sports Plus" beginning Monday, April 22nd.



for that special event? come by or call Opal & Jill Lovelace's on Turnpike Mtn. Rd.

(Gravity Hill) Formal Dresses & Tuxedos available for rental Call for directions:423-2770 or if no answer call 423-6237 Open daily after 3:00 p.m. Saturdays 10-6 Sunday 1-6

Paved access has been completed from Burton's 1-Stop on Highway 30 to Piney Grove Campground. Construction crews will be completing shoulder work along this section of road, so campers are advised to drive cautiously. Other routes to the campground remain open, but are still under construction and provide poor accessiblility.

Holcut Memorial Park will remain closed this summer due to construction of additional facilities. If you have questions, please call the Bay Springs Resource Office, Monday -Friday, 7:30 a.m. - 4:00 p.m. at (601) 454-3481.

# ~ On mer O WELCOME HAMILTON-RYKER TO IUKA GRAND OPENING AND OPEN HOUSE WEDNESDAY, APRIL 24th allen 1:30 P.M. THE 123 South Fulton Street HAMILTON-RYKER COMPANY COMPLETE HUMAN RESOURCES 0 "THE PEOPLE YOU NEED WHEN YOU NEED PEOPLE" im our our on



WORK, LOVE AND PRAYER...Pictured are Giovanni, Connie Mae, Hernest Hudson, Jim Clark, and Aunt Mary Jane Seago. These three ladies couldn't have children of their own, but they shared their love and wisdom with Giovanni. They taught her how to work, love and pray and be the person she is today. Thank God

> I Love You All So Very Very Much Shelia Joan



HAPPY BIRTHDAY GIOVANNI ... 32 years ago, I was given a little baby girl. Her name is Giovanni Kaye Strickland Davis. She now lives in Tupelo, Mississippi. Dr. George helped me bring Giovanni into this world when I was 16 years old and I enjoyed watching her grow and learn. Kids having babies today should realize that God gave them that child to love, raise and teach, and it is God's will that you do your very best. Happy Birthday Giovanni and many more. Please remember to take time for old people and little children, because today is the last day of someones life. God Bless You, Roger and Amanda.

## Things To Remember To Forget

Love.

Forget each kindness that you do As soon as you have done it. Forget the praise that falls to you The moment you have won it. Forget the slander that you hear Before you can repeat it. Forget each slight, each spite, each sneer,





Lordy, Lordy, Look Who's 80! Love, Your Daughter & Two Sons



Happy 35th Birthday April 20th

> Love, Chunk & Chad

Iuka Schools Lunch Menu

I Wish Bubba

A Happy Birthday

On April 17th

He Will Be 13 Years Old

Love you,

Sissy

MONDAY Bar-B-Q on Bun baked beans cole slaw french fries Apple Pie & milk TUESDAY Tuna Salad on Lettuce Dill Spear potato chips crackers Banana Bran muffin orange half & milk WEDNESDAY Pizza

Happy Birthday I Want To Wish Uncle Norman A Belated Birthday On April 12th He Turned 22 Years Old Love,

Your Niece



Cathia Butler, daughter of Mr. and Mrs. Terry Butler of Tishomingo, was recently chosen for the Leadership 1990-91 plaque at the Tishomingo Church of Christ. This award is part of the Lads to Leaders/Leaderettes program. At the annual convention in Nashville, Tn., she also received a bronze trophy for the memorization of 100 scriptures and a AA rating in Bible Reading. Along with these awards, she received several certificates-Peace Leadership, Spiritual Progress, Pioneer Merit - for her outstanding behavior in the Lads to Leaders/Leaderettes and in life. Cathia also received a \$100 savings bond and a trophy for demonstrating service, responsibility, leadership and knowledge. Cathia is the granddaughter of Mr. and Mrs. Vernon Nunley of Cherokee, Al, and Mr. and Mrs. Eugene Butler of Tishomingo.



Michael Hodgin, son of Mr. and Mrs. Todd Hodgin of Tishomingo, and Chaylee Butler, daughter of Mr. and Mrs. Terry Butler of Tishomingo, were the "Huriters with the Most Eggs" at an Easter Egg Hunt on March 23. A family picnic and this hunt were held for the kids of the Tishomingo Church of Christ at Tishomingo State Park. These two children were lucky enough to find the most eggs. Congratulations, Chaylee and Michael!



## Lads To Leaders/ Leaderettes Compete

Nine youth of the Tishomingo Church of Christ recently attended the Lads to Leaders/Leaderettes Convention in Nashville, Tn. This convention is designed to help the youth of the church to develop leadership characteristics in their everyday activities. These young people competed in the categories of song leading, Bible reading, speech, banner preparation, and scrapbook preparation. This group represented Tishomingo well in that several awards were received. The entire group prepared a scrapbook of the year's activities, which won the "Special Award for Creativity". These young people, left to right, and their awards are: (front) Dustin Ware - Certificate of Recognition and AA in Bible Reading; Michael Strickland · Certificates for Friendship and Character Improvement and AAA in Bible Reading; Cathia Butler - Leadership Plaque, Centurion of Scripture Bronze, Certificates for Conduct, Volunteer Spirit, and Social Graces, AA in Bible Reading, Free week at May Maywood Christian Camp, \$100 Savings Bond, and a trophy for Christian service; Michelle Strickland

Certificates for Family Relationship Character Improvement, and Frier dship, AA in Bible Reading, Free week at Maywood Christian Camp \$100 Savings Bond, and trophy fr Christian service; Wesley McNall Leadership Plaque, Centurion Scripture Gold, Certificates to Citizenship, Second Mile Service, and Pioneer Merit, AAA in Bible Reading Free Week at Maywood Christian Camp, \$100 Savings Bond, and trophy for Christian service; Deedra Bailey - Certificates for Character Improvement, Social Graces, and Peace Leadership and AAA in Bible Reading; (back) Bill Bates . Cer. tificates for Second Mile Service Achievement, and Spritiual Progress AAA in Bible Reading, and Free week at Maywood Christian Camp; Jennifer Hester - Centurion of Scripture Gold and Certificates in Citizenship Dependability, and Industriousness John David Strickland - Leadership Plaque, First Place 10th Grade Boys Speech, Centurion of Scripture Gold, AAA in Bible Reading Cer. tificates for Social Graces, Conduct and Citizenship, Free Week Maywood Christian Camp, \$100 Savings Bond, and a trophy for Christian service. CONGRATULATIONS to all these

Tis

young people for the Christian qualities they have gained.



Wherever you may meet it.

Remember every kindness done to you Whate'er its measure. Remember praise by others won, And pass it on with pleasure. Remember every promise made, And keep it to the letter. Remember those who lend you aid, And be a grateful debtor.

Remember all the happiness That comes your way in living. Forget each worry and distress. Be hopeful and forgiving. Remember good, remember truth, Remember heaven's above you; And you will find through age and youth That many hearts will love you.

#### MFWC 20th Century Club News

The 20th Century Club met on April 11, 1991, in the home of Willadeen Thorne. The meeting was called to order by Mrs. Mildred Hill and she led the members in the Pledge of Allegiance to the Flag.

Willadeen Thorne gave the devotional entitled "The Prayer of Faith", by Hannah More Kohaus. In the absence of Fredda Sanderson, Treasurer Mildred Hill gave the Treasurer report. Willadeen Thorne reported on the plans and work completed on the Mothers March for the March of Dimes, to be held on April 20th and 21st.

The club will host the Senior Social at the luka Public Library on Monday, April 15th, plans were completed for the social. On Thursday, April 18th, Mrs. Myra Rainey will present the Jane Perry Hudson Award to a 6th grade student, at the Elementary School.

After the business session Mildred Hill presented Mrs. Martha Dobbins, her guest speaker. Mrs. Dobbins gave a very informative program on Art. She displayed three paintings and two portraits of her work and explained in detail the work involved in painting.

The portraits were of her Grandfather and Great-Grandfather, the Great-Grandfather was borned in 1807 and had 9 children. She stated that painting was something anyone can do and for her it was very tranquil and relaxing. She said taking Art made you appreciate the beauty of the world.

Everyone enjoyed the program and Mrs. Dobbins visit.

The next club meeting will be hosted by Maxine Wade on April 25, 1991.



ESSAY CONTEST WINNER...Shauna Daniel, daughter of Mark and Dianne Daniel, is - the winner of the Tishomingo County Soil and Water Conservation District's Annual Essay Contest. Shauna is in the 6th grade at Tishomingo School. Following is her winning essay.

Conserving Our Natural Resources By: Shauna Daniel Tishomingo School Grade 6

The wildlife of our country need help. Land is eroding, and trees and grasses are being cut. As citizens of the United States we should help join the fight to preserve our wildlife.

Some ways to preserve our wildlife are to plant trees, hedges, and windbreaks, improve pastureland, manage our marshes, and protect streambanks from erosion. This is only the beginning.

Farmers and ranchers can make effective decisions regarding wildlife production on their land. Nearly all of the 2,200,000 farmers and ranchers in the soil conservation service practice at least one wildlife protection plan.

One practice the farmers use are stripcropped fields which help attract twice as many birds as normal fields. These fields have more "edge" where food and cover are close together. Stripcropped fields are applied at a rate of about 570,000 acres a year.

Another way to prevent erosion is to protect land from floods. To prevent lands from flooding you need to improve channels and increase drainage ditches.

Many farmers and landowners are constructing ponds. This way fish and wildlife will have the water supply their life demands.

We need to pull together as a nation to preserve our wildlife. If we don't have wildlife the whole cycle of life will be interrupted.

Preserve, protect, and prevent that's my motto.

Remember to preserve a better life for all of us, stop soil erosion and protect the future of our natural wildlife.

#### **Burnsville Class 1970**

The Burnsville High School Class of 1970 would like some input on having a yearly reunion. Please call Kathy Whitehead at 423-3890; Shelia Phifer at 438-6917; Shirley Grimes at 423-5706; or Gary Bobo at 462-7895. french fries whole kernel corn peanut butter cookie applesauce milk THURSDAY Bar-B-Q Chicken creamed potatoes green beans rolls, fruit & milk FRIDAY Ham & Cheese Sandwich lettuce and tomato french fries spice cake with glaze & milk

#### **County School Menu**

April 22 - 26 MONDAY Foot Long Hot Dog Chili or Sweet Relish, French Fries Cake with Strawberries, Milk TUESDAY Chicken Nuggets, Creamed Potatoes, Green Beans, Buttered Rolls, Juice Bar, Milk WEDNESDAY Tuna Salad, Raw Vegetables, Corn on the Cob, Crackers, Choice of Fruit, Milk THURSDAY Spaghetti, Green Salad, Buttered French Bread, Sliced Pineapple, Milk FRIDAY Steak Sandwich, Lettuce and Tomato, French Fries, Whole Kernel Corn. Apple Pie, Milk

#### Register Now For Babysitter's Workshop

The Tishomingo County Extension Office, the Tishomingo Red Cross and the luka Public Library are sponsoring a Babysitter's Workshop for anyone interested in obtaining skills to care for young children. Skills to be taught are supervising children, carrying out instructions, handling emergencies, and playing with children. You will also be taught to provide simple first aid, recognize safety hazards, and to think clearly in an emergency. Each participant who completes the 8-hour course will receive a certification card. A file will be maintained at the library of those who complete the course. The names will be made available to anyone who. is interested in April 23 from 3:30 till 5:30. The sessions will run for four weeks. To register, or for more information call the luka Public Library at 423-6300

## Pharmacy & Your Health

#### Low Thyroid: More Common in Women

Having low thyroid hormone levels is know as *hypothyroidism*. In this condition, the thyroid gland, which is located in front of the windpipe, produces too little thyroid hormone for the body's needs. Thyroid hormone affects most body cells, and a deficiency results in several problems including fatigue, intolerance to cold, dry skin, puffiness of the hands and face, and constipation. Persons who have hypothyroidism may be overweight and prone to recurrent infections.

According to a recent issue of *Pharmacy Times*, between six and eight million Americans suffer from hypothyroidism. Women are five times more likely to develop hypothyroidism than are men. About 10 percent of women over the age of 40 have the condition.

Thyroid gland function can be determined with blood tests that measure the body's two main thyroid hormones. When hypothyroidism is diagnosed, a hormone supplement may be prescribed. These supplements are prepared synthetically or are derived from animal sources (from beef and pork thyroid glands). While supplements provide control for the condition, hypothyroidism usually continues throughout life. The person with hypothyroidism can expect to live a healthly life if appropriate amounts of thyroid supplements are taken regularly.

For Additional Information About Your Health Care Needs Visit:

Curtis Drugs Elm Shopping Center 619 Hwy. 25 South Iuka, MS 38852 Phone 423-3676 John David Strickland, right, son of Mr. and Mrs. John B. Strickland, Jr. of Tishomingo, was chosen for first place honors in speech competition in the division of Tenth Grade Boys recently at the Lads and Leaders/Leaderettes Convention in Nashville, Tn. John David competed against many from several states. Along with this honor, he received a gold trophy for the memorization of 100 scriptures in one sitting and a AAA rating in Bible Reading. He was also honored with the Leadership plaque 1990.91 by the Tishomingo Church of Christ for outstanding leadership in all phases of life. John David received several certificates. \$100 savings bond, and a trophy for demonstrating service, responsibility Leadership, and knowledge. John David is the grandson of Mr. and Mrs. Hubert Thorn of Red Bay, Al., and Mr. and Mrs. John B. Strickland of Tishomingo.



Wesley McNatt, right, son of Steve McNatt of Tishomingo and Carolyn McNatt of Memphis, Tn., was recently chosen for the Leadership 1990-91 plaque for his outstanding behavior in all phases of life. This award was given by the Tishomingo Church of Christ as part of the Lads to Leaders/Leaderettes program. At the annual convention in Nashville, Tn., Wesley earned a gold trophy for the memorization of 100 scriptures in one sitting and a AAA rating in Bible Reading. Along with these awards Wesley received several certificates a \$100 savings bond, and a trophy for demonstrating service, responsibility, leadership, and knowledge Wesley is the grandson of Mrs. Violia Graff of Memphis, Tn., and Mr. and Mrs. Quthel McNatt of Tishomingo. He is the great grandson of Mr. Arlie McNatt of Tishomingo.





# Renee' Marlar To Wed Steven Walker In May

Mr. and Mrs. Harmon W. McGill Jr. of luka are proud to announce the engagement and forthcoming marriage of their daughter, Jacqueline Renee' Marlar to Steven Nez Walker, son of Mr. and Mrs. James Floyd (Pete Walker and Mr. and Mrs. Frankie Luttrell, both of luka

The bride-elect is the daughter of Tommy Marlar of Burnsville and the granddaughter of the late Mr. and Mrs. Charlie M. Dean of luka and Mr. and Mrs. Clifton Marlar of Burnsville.

Renee is a 1988 graduate of N.E.M.C.C. and attended University of North Alabama in Florence.

The groom-elect is the grandson of Mr. and Mrs. Pete Walker of luka and Mrs. Ellen Robinson and the late Mr. Sidney Robinson of luka.

Steven is a 1987 graduate of N.E.M.C.C. and will be graduating in May from Mississippi State University with a degree in electrical engineering. He has accepted a job with Champion International in Canton, N.C.

The couple will exchange their vows on May the 17th at 7:00 p.m. at the luka Baptist Church. A reception will be held in the fellowship hall at the church immediately following the ceremony. Invitations will be mailed

to out-of-town guests only. All friends and relatives of the couple are invited to attend.

The couple will be making their

## **Members To Attend District** Convention

leadership of club president, Rilla Wiley, and president-elect, Olivia Jones, will be represented at the Mississippi District Convention of Pilot International to be held April 19-21 at the Ramada Inn METRO in

Festivities will begin with a patriotic opening ceremony at 8 p.m. on April 19, the convention theme will be "Share the Magic of Friendship". This meeting promises to draw hundreds of delegates and other Pilot members from Mississippi, according to District Governor Lillian Hayward of Grenada.

will go on to compete for the international title at the 70th Annual Pilot

Thursday, April 18, 1991 Page 5 International Convention in Atlanta,

GA in July. The Disabled Professional

Woman of the Year Program is spon-

sored by Pilot International, the Pilot

International Foundation, and the

President's Committee on Em-

ployment of People with Disabilities.

In attendance at the Mississippi

District convention in Jackson will be

one of the organization's inter-

national officers, Marilyn Rose, of

Bartlesville, Oklahoma. She will ad-

dress the convention body with an of-

ficial report from Pilot International's

The convention banquet will

feature installation of the 1991-92

Mississippi District Officers. In-

coming Governor will be Rhonda Jo Denton of Meridian. New officers will

assume office September 1, 1991.

Rilla Wiley of the luka Pilot Club will

serve as a member of the Award's

Jury for the Mississippi District in

Pilot Club International is a global

organization of executive, business

and professional leaders working

together to improve the quality of life

in local communities and throughout

Harmony Club Meets

"April has put a spirit of youth in

everything", stated the President,

**Executive** Committee

1991-92.

the world.

Lois Tucker, as she called the meeting to order. The lovely home of Dudgar Daniel was the setting for the April 15th meeting with Joyce Robertson as co-hostess.

The devotional was given by Vada Kay, using as her scripture II Corinthians 4: 16-18 and giving 10 reasons to be thankful. Dudgar Daniel led the prayer

The Health and Nutrition chairman, Glenda Johnson, gave an educational report on "Diabetes and Stress".

The child & family chairman, Dorothy Hayes, gave a report on Child and Family Development Issues in Grandparenting".

Marquita Greenaway gave a helpful hint on unstopping a drain, using 1/2 cup soda and 1 cup vinegar

The demonstration on wild flowers was given by Lois Tucker. Several wildflowers plants were shown, leaflets were passed out showing colored pictures and a discussion on the subject.

Members present other than the above mentioned ones were Margie Davis, Nedra Walker and Delma Dean. The meeting adjourned with the

May meeting to be with Vada Kay and Nellie Taylor.

Delicious refreshments were served by the hostesses.



# Briggs - Gibbs Plan May 4th Nuptials way 4th will mark the marriage of Cliff High School and will receive a

inecia Stephan Briggs and Glenn Gibbs

The ceremony will take place at the ane of the bride's parents, at 3:00

Wrs. Peggy Smith of Nashville, TN Mr. Gary Briggs of luka, MS are reparents of the bride.

the bride's grandparents are Mr. ward Long of luka and Mrs. Hester Ins Long of Nashville, TN. Mrs. tille Briggs and the late Mr. George iggs of luka.

**Wiss Briggs graduated from Glenn** 

# At The Old Courthouse By: Christian Evans

Nashville.

They would come to the old courrouse dressed in everything from we jeans to long white wedding wwns." says Margaret June Riley. You could watch the young couples ome in on the bus and go across the treet to get married." Mrs. Riley yew up in the Woodley home right text door to the Old Tishomingo bunty Courthouse while it was still verating as the marriage capital of the South.

From 1889, over 44,000 marriage tenses were issued in the Circuit lerk's office and are on county stords today. Eighty two books hold Mrecords of how 88,000 lives joined gether. Many of these weddings

records are gone from 1870-1887. The last official wedding occured Heritage Day of 1988 when Grant and Jackie Holland were married at the courthouse.

Bachelor's degree in Human

of Vanderbilt University, May 10th.

Development from Peabody College

Mr. and Mrs. Ira Gibbs of Oxford,

MS are parents of the groom-elect.

The groom's grandparents are the

late Mr. and Mrs. Red Davis and the

late Mr. and Mrs. Henry Gibbs all of

West Point, MS. Mr. Gibbs graduated

from Lafayette High School in Ox-

ford, MS and received a bachelor's

degree in Electrical Engineering from

Vanderbilt University. He is owner of

Electronics Solution Laboratory in


Many people come through the old courthouse each year to reminisce their own wedding that happened from twenty to over fifty years ago. In many cases, they like to have their vows renewed in a special ceremony in the same place that they were first united.

This year we will be offering Heritage Day Weddings to anyone who either wants to renew their wedding vows or have a "Play" wedding for Heritage Day 1991 so that they can proudly say "I was married at the Tishomingo County Courthouse once....or twice.

Card of Thanks

Words cannot express our appreciation for all that you have done during our loss of Edd Hannon. All the cards, phone calls, food, flowers and visits meant so much. Special thanks to the Rev. Bill Hobson, Cutshall Funeral Home, luka Hospital E.R. Staff and the luka P.D.

Christine Hannon The Hannon & Clark Families



# home in Ashville, N.C. Local Pilot Club

The Pilot Club of luka, under the Jackson, Mississippi.

we place right in the old cour

Many people can still remember ww preachers would line the wall in courthouse foyer waiting to see the would get the next couple uming into the building to be arried. Couples would travel from and near to luka for their wedding tause at the time there was no test or waiting period required. legal age limit was lower than her states, which led many a meo and Juliet to elope.

Miss Mattie Faye Pace served in flous county offices from the 20's until the old courthouse used in 1971. She sold many arriage license during those years <sup>cluding</sup> the license of Mr. and Mrs. ed Foley. Mr. Foley was a country usic legend in the early days of the and Ole Opry. Singer Pat Boone <sup>30 made</sup> it big in both popular and untry music and is the husband of vley's daughter. The Foley's granaughter, Debbie Boone, also came popular in the 1970's for her "You Light Up My Life." Just ink, all that started when Miss Pace a couple of kids a marriage

<sup>No one</sup> knows for sure who the first uple was to be married in the new nomingo County because the

(Heritage Day is April 27th. Weddings will take place from 9:00 until 4:00 at the Old Courthouse. There will be no charge, but a donation to the museum will be appreciated. O.K. Fellows, time to get on your knees and do some serious courtin'. You only have a week. Happy sparkin' folks!)

## In Service

Army National Guard Pvt. Billy S. Honeycutt has completed an armor crewman course at Fort Knox, Ky.

The course is designed to teach the crewman to serve as a member of an armor unit in defensive and offensive combat operations. The addition to basic combat training, the soldier was taught to drive the armored weapon, load and fire and weaponry, perform ammunition supply duties, and to process intelligence and operations data.

Honeycutt is the son of Sidney W. and Nora M. Honeycutt of Rural

Route 1, Burnsville. He is a 1990 graduate of New Site High School, Booneville.

Card of Thanks

The family of Edna Earl "Polly" Puckett gratefully <sup>tok</sup>nowledges the many acts of kindness during her illness in our time of sorrow, the friends, neighbors and loved hes for their compassionate acts of love and respect hich are too numerous to mention. Thanks to the staffs Helen Keller Memorial and Humana Shoals Hospitals, Dr.'s T. Patrick Daugherty, William Collignon, Barton itchell and Brian Larson. To Cindy Hardwick and <sup>Sericare</sup> Home Health Agency, to Jimmy Bennett and the aff of Bennett Pharmacy, to Bro. David R. Wright and <sup>bro.</sup> Crawford Retherford for the wonderful words of <sup>om</sup>fort, to Debbie Wright for the beautiful music and to an's Funeral Home for their sympathetic Aderstanding in our time of need and sorrow. To everyone Who sent flowers, brought food, ran errands and so much <sup>Nore</sup>, we are most thankful. To her co-workers at <sup>Ishom</sup>ingo Shoe Co. for your moral and finanacial support and to everyone who uttered a prayer for Polly, we thank <sup>You and</sup> we thank God for you.

James Winford Puckett Brenda and Mike Holt and Bryan Sandra and John Cain Lisa and Tim Johnson and Eric

CALL WAITING lets you talk on the phone and still get important calls, for \$2.50 a month. Plus, when you're out and want to call home, you can always

get through. Order by May 31 and save the \$15.50 connection charge. Call 557-6400.

Who says Mama's always right?



A BELLSOUTH COMPANY Make your life a touch easier." Call On Us."

Note: Rates and savings differ from state to state and are higher for business. ©1991 South Central Bell

Mama always said, "Howard, you can't have your cake and eat it, too."

But I can with Call Waiting, because it lets me talk on the phone and still get Mama's calls, too.

Page 6 Thursday, April 18, 1991





#### Page 8 Thursday, April 18, 1991

Tishomingo County News - Vidette - Belmont News



#### **BELMONT GIRLS**

JUNIOR HIGH COUNTY CHAMPS The Belmont Junior High girls defeated luka by a score of 50-13 to win the county championship. The

team finished the season undefeated. Standing, from left, are Coach Glen Harrison, Andrea Fennell, Susan George, Tiffany Dill, LaDonna Hayes, Holly Sullivan, Shauna Holcomb,

Stephanie Gorsuch, Leah Shook, Candace Chumbley, Kasey Reeves, Laura Credille, Christa Hutchinson, Misty Byram, Kendra Moody.



BELMONT JR. HIGH BOYS WIN CHAMPIONSHIP COUNTY Belmont's Junior High boys' team captured the county basketball defeating championship by

Tishomingo 58-43. Belmont finished the season with an undefeated record. Kneeling, form left, are manager Jason Scott, Rodney Epps, Josh Morris, Brent Barker, Grant Hastings, and manager Jason Newell.

Standing, Coach Glen Harrison, Allan Enlow, Bryan Morphis, Monte Montgomery, Bryan Horn, Jansen Parrish, Brent Harris, Darrell Montgomery, Jon Pounders, Eric Moore, Kevin Tessener.





Boosters Easter Pageant, 9 - 11 years: 3rd alternate · Kara Christy, daughter of Doug and Cindy Christy, luka; 1st alternate · Amanda Cain, daughter of

Winners In The Tishomingo Band Donnie and Gale Cain, luka; Winner Jessica Hopkins, daughter of Jim Hopkins and Cindy Hovater, Russelville, Al; 2nd alternate - Alisha Grace Morgan, daughter of Darlene

and Bruce Morgan, Cherokee, Al; 4th alternate - LaJanea Inlow, daughter of Jerry and Patsy Allred and Lance Inlow, luka.

Photography by Charles



Winners In The Tishomingo Band Boosters Easter Pageant, 12 - 15 Years: 3rd alternate - Katrina Daily, daughter of Kary and Sue Daily,

participate in National Library Week (April 14 - 20).

Door prize were won by Mrs. Jean Crane and Mrs. Kathleen Moore. Refreshments were served by Mrs. Ida Travis.

#### **Thank You Girl Scout Leaders**

April 22 is Girl Scout Leader Appreciation Day. I would like to thank all the Girl Scout leaders in the luka service unit for their dedication and service this year. These ladies given all their time and love to make Girl Scouting possible. If you see one of the following leaders, tell her thank you for a job well done: Nancy Beard, Pam Chatam, Teresa Darwin, Margret Hubbard, Margaret Gray, Faye McKissick, Jan Anglin, Sherry Thacker, Cricket Frye, Sherry Johnson, Anna McGee, Sheila Cooley, Burnette Bryant, and Sandra Foster.

Petty, daughter of Mike and June Hardin, Tishomingo; Winner - Latasha Gallahar, daughter of Mr. and Mrs. Jerry Gallahar, Tishomingo; 2nd alternate - Natalie Fowler, daughter of

Charlotte Bridges, alternate · daughter of Mr. and Mrs. J tkie Bridges, luka. Photography by Charles



**B-TEAM JUNIOR HIGH GIRLS** 1991 COUNTY CHAMPS -- The Belmont B-team junior high girls defeated Tishomingo 35-4 to win the county basketball championship. The B-team girls closed the season

#### Mt. Gilead Homemakers

Mrs. Mary Anice Sitton called the meeting to order and gave the thought for the month, when the Mount Gilead Homemakers Club met, Tuesday, April 9, 1991: April hath put a spirit of youth in everything.

The devotional, Testimony of the Redeemed, was given by Mrs. Kathleen Moore. The scripture was taken from Psalm 107: 9 and Titus 2:14. Prayer was by Mrs. Ida Travis.

Mrs. Jean Crane gave the citizens

without a loss. Kneeling, from left, are Susan George, Kendra Moody, Amy Humphries, Ellen Thompson, Kresta Cain. Standing, Coach Glen Harrison, Sandy Wiggington, Rebecca Wilson, LaDonna Hayes, Holly

Sullivan, Leah Shook, Stephanie Gorsuch, Veronica Hutcheson, Kasey Reeves, Christa Hutcheson, Starla Deanna Wilemon, Misty Harris, Vaughn.

Photo By Billie Freeland

Anice Sitton.

Committee Project Report on the new school. Projects discussed were the nature trail, health and fitness, community learning center, flowers, and the library center. Signs of Spring was read by Mrs. Jean Crane.

Issues in Grandparenting, a child and family development educational report was given by Mrs. Kathleen Moore. The minutes and treasurer report was given by Mrs. Moore.

A report on the quilt fair was given by Mrs. Ida Travis and Mrs. Mary

The demonstration, WILD FLOWER WATCH was presented by Mrs. Ida Travis who showed the region of most common occurrence in Spring, Summer, and Autumn. The room was decorated with bouquets of wild flowers. Mrs. Travis tested the members to see how many of the wild flowers in the bouquets they could name. Also on display were books from the library on Wild Flowers.

Plans were made for the club to



We Accept Unocal 76, American Express, Mastercard, Visa and Discover

If you are interested in becoming a leader, please call Joanne Beard at 423-1720.

Thank you, Joanne Beard

#### "Heritage Day 91"

A final meeting of the "Heritage Day Committee" to tie up any loose ends for this year will be held at the luka Library on April 23, at 6:30 p.m.

All committee chairmen and women are urged to attend.

#### **Iuka Pilots Celebrate International Dinner**

Members of the luka Pilot Club met for a special dinner meeting on April 8 in the beautiful lake home of Mrs. Beth Davis at River Trace. Each member prepared and brought a dish from a distant country to celebrate Pilot's International Relations with other countries. Pilot Clubs are now located in nine countries and the United States. Pilot supports various projects in countries throughout the world.

Dishes prepared were from numerous countries: Italy, England, France, Spain, and Mexico. Members enjoyed travel books, articles from other countries on display, and most of all the view of Pickwick Lake and lovely dogwoods blooming close.

President Rilla Wiley shared with the club a Certificate of Appreciation from CARE which the club received for contributions to the special "Project Womanpower". Through "Project Womanpower" Pilot supports a revolving loan program for women in small businesses in Peru.

CARE contacted Pilot recently to request help from Pilot members and clubs concerning the cholera epidemic in Peru. To date there have been 22,500 confirmed cases of cholers in Peru and many deaths. Pilot contributions will be used to purchase medical supplies, printing of educational and warning materials.

Program chairman for the meeting was Diane Segars, who also brought a guest to the meeting...the newest navigator in the luka Pilot Club, Thompson Matsunaga Segars. Thompson proved to be the hit of the party!

Winners In The Tishomingo Band Boosters Easter Pageant, 16 - 18 years: 3rd alternate · Latasha Johnson, daughter of Jimmie Dale Johnson, luka; 1st alternate · Sabrina Thorne, daughter of Willie and

Jeanette Thorne, Tishomingo; Winne Felicia Southward, daughter of Georgia Johnson, Tishomingo; 2nd alternate, Sudora McRae, daughter of Linda Rogers, Belmont. Photography by Charles



- Fresh or Silk Flowers
- Complete church, home or park set-up for weddings Invitations
- Decoration for receptions
- Full service florist

#### Thursday, April 18, 1991 Page 9

# Congratulations To The Winners Of The Easter Pageant In Tishomingo



CASTER PAGEANT WINNERS ... Win- Cavness, luka; Winner - Callie Clark,

ners in the Tishomingo Band daughter of Don and Connie Clark, Roosters Easter Pageant 0-12 months luka; 4th alternate · Amber Hall, Booster 1st alternate - Kellie Cav- daughter of Gary and Angela Hale, ness, daughter of Mr. and Mrs. Tim Golden; 3rd alternate - Jordan Brooke

Hester, daughter of Roger and Lenora Hester, Golden; Not pictured 2nd alternate Brooke Ashley May, daughter of Michael and Jennie May, Fulton.

**Photography by Charles** 

Winners In The Tishomingo Band Boosters Easter Pageant, 0-12 month boys: 2nd alternate Kyle Eaton, son of Jim and Lynn Eaton, Dennis; 3rd alternate - Tanner Sparks, son of Ted

and Wendy Sparks, Belmont; 1st alternate · Joshua Mitchell, son of William and Pam Mitchell, Ray Bay, AL.; Winner - Justin Wadkins, son of Dwight and Leanne Wadkins, luka;

4th alternate - Jared Helton, son of Doug and Kathy Helton, luka; 4th alternate · Jacob Davis, son of April Davis, Dennis

Photography by Charles



Winners In The Tishomingo Band nie Kennedy, daughter of Jimmy and Boosters Easter Pageant, 13 months - Jennifer Kennedy, Tishomingo; 1st 2 years girls: 4th - alternate Alexander alternate - Bentley McClain, daughter Griffin, daughter of James and Debra Jeff and Shelania McClain, luka; Win-Griffin, Belmont; 2nd alternate Whit- ner - Hope Jenkins, daughter of Karen

and Wayne Jenkins, Fulton; 3rd alternate - Alexandra Pierce, daughter of **Tim and Karen Pierce, Belmont.** Photography by Charles



Winners In The Tishomingo Band Boosters Easter Pageant 13 month - 2 years boys: 1st alternate - Jared Blunt son of Jerry Jerden and Teresa Blunt,

Tishomingo; 4th alternate - Tylor Sparks, son of Ted and Wendy Sparks, Belmont; Winner - Blake Jordan, son of Lee and Cheryl Jordan, Tishomingo; 3rd alternate - Deron

Clark, son of Don and Connie Clark, luka; 2nd alternate - Tyler Cavness, son of Mr. and Mrs. Tim Cavness, luka.

Photography by Charles





Winners In The Tishomingo Band Boosters Easter Pageant, 3 · 5 years · girls: 4th alternate Kimberly Massey, daughter of Bobbie and Shirley Massey, Tishomingo; 2nd alternate -Erica Phifer, daughter of Leah and Wayne Phifer, luka; Winner · Misty Yarber, daughter of Jeff and Tammy Yarber, luka; 1st alternate - Hope Bailey, daughter of Susan Bailey, Tishomingo; 3rd alternate - Mandy Hester, daughter of Jesse and Charlotte Hester, Red Bay, AL. Photography by Charles

Winners In The Tishomingo Band Boosters Easter Pageant: 6 - 8 years:

3rd alternate - Lacy Rattiff, daughter of Steve and Kathy Rattiff, Belmont; 1st alternate - Stacie Sparks,

daughter of Ricky and Pat Sparks, Tishomingo; Winner · Brandy Moore,

daughter of Wayne and Joan Moore,

Dennis; 2nd alternate - Hope Michelle

Gann, daughter of Jimmy Dale and

Bonnie Gann, Tishomingo; 4th alternate - Carrie Day, daughter of Gina

Photography by Charles

Winners In The Tishomingo Band Boosters Easter Pageant, 3 - 5 year old boys: 1st alternate - Scott Elliot Sparks, son of Donnie and Charlotte

Sparks, Belmont; Winner Christopher Harris, son of Tony and Susan Harris, Tishomingo. Photography by Charles

NASA PARK

# Thank You

The Tishomingo Band Boosters would like to thank everyone who helped to make our 7th annual Easter Pageant a success. We would especially like to thank: Mr. Gary Taylor for being our emcee, Mr. Rodney Alexander for playing the piano, Mr. Faye Crowe for the flowers and Mrs. Claire Stone for all of her help. We would also like to thank Mr. Charles Swimmer and his wife, Charlotte, for their help with our advertising pictures and for taking pictures at our pageant, and also First American National Bank for their sponsoring the publication of these pictures. We appreciate each and everyone of you.

RIENZI

ererererereres

FIRST AMERICAN NATIONAL BANK THE STEPAHEAD SMBANK

Day, Dennis.

BELMONT

UKA- downtown & southside

**BURNSVILLE** 

GOLDEN

TISHOMINGO

Page 10 Thursday, April 18, 1991

Deaths-----

## "Zeal Without Knowledge"

"Zeal is a wonderful thing. It has accomplished a great deal. Without i "Zeal is a wonderful thing. It has accomplished a great deal. Without i "Zeal is a wonderful thing. It has done. But zeal is not everything. The not much that is worthwhile can be done. But zeal is not everything. The not much that is worthwhile can be done. But zeal is not everything. The not much that is worthwhile can be done. not much that is worthwhile can be destroyed for lack of knowledge' (Hose a wrote: 'My people are destroyed for lack of knowledge' (Hose and prayer to be a strong to be and prayer to be a strong to be Prophet Hosea wrote: My people and my heart's desire and prayer to God (Ho 4:6). Paul said of Israel: 'Brethren, my heart's desire and prayer to God ( 4:6). Paul said of Israel: Brethlen, For I bear them record that they have a list of God for Israel is, that they might be saved. For I bear them record that they have a list of the save a list of the sa zeal of God, but not according to knowledge.' (Rom. 10:1) al of God, but not according to kine main runs on the principle that it does how "Yet the religious world in the main runs on the principle that it does how

"Yet the religious world in the what you do nor how you do it, just so the make much difference, if any, what you conscience is clear - just so it suits you.

suppose we have somewhere a mass of material that is gathered, and "Suppose we have somewhere a latter a strengthered, and a speaker mounts an improvished platform. He calls attention to the material speaker mounts an improvished platform. The greatest architect in the world be speaker mounts an improvisited presence of the material and the plans for the building. The greatest architect in the world has been and the plans for the building. There are enough copies of and the plans for the building. The second has been employed, and has drawn the plans. There are enough copies of plans for employed, and has drawn the plans of the occasion invites over employed, and has drawn the plans for everybody to have one. The speaker of the occasion invites everyone to go everybody to have one. The speaker of the occasion invites everyone to go everybody to have one. The speaker work he wants to do in the way to work in his own way and to do whatever work he wants to do in the way to work in his own way and to be way he wants to do it. The plans are ignored. Every man follows his conscience he wants to do it. The plans are given and hammering such as the world had never Wouldn't there be a sawing and hammering on the job having his Wouldn't there be a sawing under workman on the job having his way about seen? Think of it! Every workman on the all, We all like to have our about seen? Think of it! Every working and all like to have our way about everything he did! That would suit them all. We all like to have our way. But everything he did! That would suit use that way. But way but way but what about that wonderful building? No sensible man would allow a crowd what about that wonderful building? of workmen to build him a house that way. And yet that is what a great

of workmen to build finit a seem to think that the Lord is doing now. just majority of religious people seem form or fashion that suits the majority of religious people scene, form, or fashion that suits them. (Batsel letting folks build in any shape, form, or fashion that suits them. (Batsel Baxter, Gospel Ad ocate, 6/8/33)

The above article was written to show the fallacy of denominations. There The above article was written building churches of the Lord. Since 1933 ap-is a pattern to be followed in building churches added such as "ac pendages to churches of Christ have been added, such as "sponsoring pendages to churches of onthinal arrangements like the "One Nation Un der God" project, a national program overseen by one church. There is a need to once again get out the blueprint. The New Testament shows only the local church with a treasury of oversight planning and executing works of evangelism, edification, and the care of needy saints.

"See that you make all things according to the pattern..." (Heb. 8:2,5) George Hutto, Brookhill Church of Christ

P. O. Box 208, Killen, AL 35645 (205) 757-1450

"Irene" Watkins "Polly" Puckett Arie Nancy "Irene" Watkins, 87,

Edna Earl "Polly" Puckett, 53, died Thursday, April 11, 1991 at the Humana Shoals Hospital in Muscle Shoals, Al., after a sudden illness. She was an employee of the Tishomingo Shoe company for 35 years. She was a member of the **Revelations Quartet and a Baptist.** 

Services were at 3 p.m. Saturday at the Ludlam Funeral Home Chapel with the Rev. David Wright and the Rev. Crawford Retherford officiating. Burial was in the Memorial Garden Cemetery in luka.

Survivors include her husband, James Winford Puckett of luka; three daughters, Brenda Holt of Cherokee, Ala., Sandra Cane and Lisa Johnson, both of luka; her mother, Gladys Viola Hudson of luka; four brothers, Charles Buddy Hudson of luka, Larry Hudson of Glenn, Donald Hudson and Robert Hudson, both of luka; three sisters, Dorothy Wilson of luka, Louise White of Burnsville and Patricia Peters of Corinth; two grandchildren.

Pallbearers were Barney Dick, Tommy Howell, Charles Hardwick, Wayne Thorne, Lenny Hudson and Larry Hardwick.

An honorary pallbearer was Larry Wayne Hudson.

## **Philip Stricklen**

Philip Ledale Stricklen, 23, died Friday April 12, 1991 at the luka Hospital. He was a graduate of Burnsville High School.

Services were at 2 p.m. Sunday at the Cutshall Funeral Home Chapel with the Rev. Terry Harmon officiating. Burial was in the Little Flock Cemetery.

Survivors include his parents, James and Verna Stricklen of Burnsville; three sisters, Mary McCoy of Rienzi, Peggy Smith of Glen and Loretta Jones of Corinth; two brothers, Jimmy Stricklen and Michael Stricklen, both Burnsville; his grandmother, Bethany Benefield of Haleyville, Ala.

## **Dexter Loveless**

Dexter Lee Loveless, 72, died Saturday April 13, 1991 at the Veteran's Administration Hospital in Memphis. He was a retired employee of the state Highway Department and a member of the Paden Baptist Chur ch. He was an Army veteran of World War II and a member of the Belmont VFW. He served as mayor of Paden for three terms during the late 1960's and early 1970's.

Services were at 3 p.m. Monday at the Deaton Funeral Home Chapel in Tishomingo with the Rev. William Burcham officiating. Burial was in the

died Thursday April 11, 1991 at the luka Hospital. She was a member of the luka Church of Christ.

Services were at 2 p.m. Saturday at the Cutshall Funeral Home Chapel with Minister Perry Taylor and Minister Lance Foster officiating. Burial was in the Pleasant Hill

Cemetery. Survivor include several nieces and nephews.

## **Bertha Brumley**

Bertha P. Brumley, 88, died Monday, April 15, 1991 at the luka Hospital. She was a member of Antioch Baptist Church.

Services were at 2 p.m. Tuesday at Cutshall Funeral Home Chapel with the Rev. Dale Hathorn officiating. Burial was in Memorial Gardens.

Survivors include three daughters, Stella Barrett and Lorene Wingo, both of luka, and Wanda Puckett of Columbus; two sons, Lindsey "Judge" Brumley and Tony Brumley, both of luka; one grandson who was reared in the home, Daylon Brumley with the U.S. Armed Forces in Saudi Arabia; two brothers, Melvin Powers of luka and Roy Powers of Burnsville; grandchildren, 20 great-14 grandchildren, one great-greatgrandchild.

#### Meeting

The Paden Volunteer Fire Department will meet on April 23, at 7 o'clock at the fire department. Anyone interested in becoming a volunteer fireman please attend.

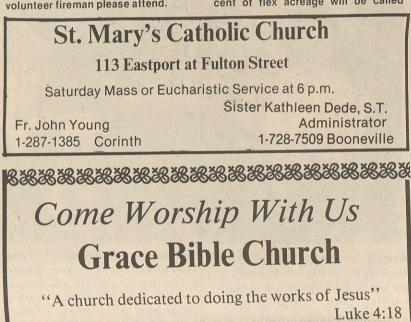
#### **ASCS Farm News**

By: Phillip A. Horn FARM PROGRAM SIGN-UP EN-DS APRIL 26, 1991: We began accepting applications for the 1991 farm programs on March 4th, Phillip Horn, CED of the Tishomingo County Agricultural Stabilization and Conservation Service, said. The U.S. Department of Agriculture announced sign-up and other acreage reduction program provisions for wheat, corn, sorghum, barley, rice and cotton.

The farm programs call for a 15 percent reduction in wheat acres; 7.5 percent in corn, sorghum, and barley acres; 5 percent in upland cotton, extra long staple (ELS) cotton and rice acres; and zero percent in oats acres. For meeting these acreage reduction requirements, Horn said farmers will be eligible for price support loans, deficiency payments and other benefits on their 1991 program crops.

"Wheat, feed grain, upland cotton and rice program participants may request 40 percent of the estimated deficiency payments at sign-up," Horn said. Estimated payment rates are \$1.47 per bushel for wheat, \$1.40 for wheat in optional winter wheat provision, \$.58 for corn, \$.56 for sorghum, \$.47 for barley, \$.15 for oats, \$.10 per pound for upland cotton, and \$3.76 per hundredweight for rice.

Under the 1991 programs, farmers will have planting flexibility on up to 25 percent of the crop acreage base, except ELS cotton. "That 25 percent is called 'flex' acreage." Horn said farmers may plant on these acres, any program crop, any oilseed, industrial, or experimental crop designated by USDA, or any other crop except fruits and vegetables. He said a list of prohibited crops will be available. Horn explained that the first 15 percent of flex acreage will be called



Pastor - Danny Lovelace Old Highway 72 West - luka FM 104.9 9 a.m. each Sunday

# **Church Directory**

BAPTIST ST. PETER MISSIONARY **Rev. Jonathan Temple AIRPORT MISSION** R. C. Scott **IUKA BAPTIST** Dr. Julian West **BELMONT FIRST Jack Maroon** HUBBARD SALEM Allen Osborn **CARTERS BRANCH** S.W. Shinault CALVARY BAPTIST **Marc Howard** MT. MORIAH James H. Taylor **GOLDEN CENTRAL BAPTIST** 

"normal flex acreage," and the

remaining 10 percent will be "op-

tional flex acreage." The program

crops planted on flex acres may be

eligible for loans. However, no

deficiency payments will be made for

program crops planted on normal flex

acreage. "Likewise, if a crop other

than the program crop is planted on

the optional flex acreage, deficiency

payments on that acreage will not be

According to Horn, Producers may

certify that they planted no acreage

to a program crop, and that fruits and

vegetable plantings were not larger

than normal, and retain their entire

program crop acreage base as if ac-

tually planted. "This 'zero cer-

tification" option is new, and will be

available to those producers who

don't participate in the program crop

The ASCS official said the amount

of regular deficiency payments that a

person is entitled to under one or

more programs for wheat, feed grains

upland cotton, ELS cotton and rice

may not exceed \$50,000, the same as

**Gospel Singing** 

Mt. Zion Baptist Church, Dennis,

MS, will have a gospel singing Satur-

day night, April 20th, at 7 p.m. The

Happy Sounds from Nauvoo,

Alabama will be the featured singers.

price support program."

for the 1990 crops.

earned.'

**MT. VERNON BAPTIST Charles Holcomb TISHOMINGO BAPTIST Terry Ledbetter BURGESS CREEK** Allen Jones **BURNSVILLE FIRST** Joe Weaver - Interim Pastor **NEW PROSPECT Bro. Doug Christy** OLDHAM J. A. Blunt PADEN Pat Howard **FIRST BAPTIST Rev. Dennis McCoy NEW SALEM BAPTIST Bro. Gary Carter UNITY BAPTIST Earl Martin RED BUD John Stovall ROWLAND MILLS Joe Hardwick HARMONY HILL Billy Paul Feltman MT. JOY BAPTIST David Wright JACKSON CAMP Mavous Phifer MAGNOLIA MISSIONARY** Willie Williams **CALVARY MISSIONARY** Michael Bright, Sr. SOUTH CROSSROADS EASTPORT BAPTIST CHURCH Pastor - Ellis Floyd Interim Paster **PROVIDENCE BAPTIST BETHEL MISSIONARY Dewey Williams MT. GILEAD BAPTIST** Larry Travis TEMPLE **Rickey Johnson** MT. ZION BAPTIST Sammy Barnett **FIFTH STREET Bill Hobson OLD PLEASANT HILL NEW LEBANON FREEWILL Gene Gilbert ANTIOCH FREEWILL** Leonard Ball POPLAR SPRINGS FREEWILL **Malcom Garrett** HIGHLAND **Mike Beasley** BETHLEHEM **Bro. Phil Dawson** 

Stanley Magill **DENNIS FIRST BAPTIST Don Hooker FIRST FREEWILL Ivan Asbury NEW LIBERTY BAPTIST** Lathon Bray SHORT CREEK Bro. Leonard Casabella WALKER MISSIONARY LITTLE FLOCK PRIMITIVE Elders Roger Browning & Herman Clark SOUTHWOOD BAPTIST James B. Brown MT. GLORY **Frankie Smith** 

**YELLOW CREEK** 

PATRICK HARMONY BURNSVILLE **Bob Brant IUKA METHODIST** Prentiss Gordon, Jr. **MT. EVERGREEN** CAMPGROUND **ROCKY SPRINGS** Bro. Jeff Dalton SNOWDOWN **PLEASANT HILL** SPRING HILL **Dale Hathorn** OI D BETHEI **Dale Blackman GOLDEN CHAPEL** Dale Blackman SALEM **BOGGS CHAPEL** PARADISE TISHOMINGO James A. Roberts BELMONT DENNIS **Ronnie Goodwin** JONES CHAPEL CHURCH Henry Diamond - New **ALLSBORO UNITED** MARGERUM UNITED Bro. Ted Brison **RIVERTON UNITED Bro. Ted Brison** INDEPENDENT METHODIST CHAPEL HILL J. G. Babb **CHURCHES OF CHRIST** MAUD CHURCH OF CHRIST **Jimmy Wisdom** IUKA CHURCH OF CHRIST

Lance Foster

**Duane Ellis** 

**Terry Smith** 

LIBERTY

**Haskell Sparks** 

Wayne Mitchell

**Howard Caperton** 

BURNSVILLE

J.T. Smith

TISHOMINGO

Winston Wilemon

PLEASANT GROVE

Bro. John Hardwick

**BEREA CHURCH OF CHRIST** 

**BELMONT SECOND STREET** 

MAINSTREET, BELMONT

EAST IUKA CHURCH OF CHRIST

APOSTOLIC CHURCH

**OF JESUS CHRIST** 

**REORGANIZED CHURCH OF** JESUS CHRIST OF LATTER DAY SAINTS Justice Manning, Red Bay, AL

UNITED PENTECOSTAL

**BURNSVILLE FIRST Jimmy Rich IUKA FIRST UNITED** Frank E. Williamson

#### NONDENOMINATIONAL

**AMAZING GRACE** TABERNACLE Bro. & Sis. R.G. Rodgers MT. ZION Bro. Gerald Grisham NORTH CROSSROADS **Travis Shea GRACE BIBLE CHURCH Danny Lovelace FAIRVIEW COMMUNITY Donald Hudson BURNSVILLE TABERNACLE** Bro. Edward Thigpen · Pastor

PENTECOSTAL **IUKA GOSPEL CHAPEL** Larry Riley CHRIST GOSPEL **Rev. Ricky Bray GRISSOM CHAPEL Billy Powers** Apostolic Friendship Chapel Church **Pastor Steve Nichelson** 

Palestine Cemetery

Survivors include his wife, Nadine Loveless of Tishomingo; two daughters, Sandra South of Memphis and Karen Gann of Paden; two sons, Michael Loveless of Lenoir City, Tenn., and Tim Loveless of Paden; his mother, Ruby Loveless of luka; one sister, Kathleen Ware of Tishomingo; one brother, Vaiden Loveless of Tishomingo; five grandchildren, one great-grandchild.

Southwood Baptist Church SBC Hwy. 72 By-Pass - Between Pleasant Hill & 25 S. James B. Brown - Pastor Sunday School, 9:45 a.m. Church, 11:00 a.m. and 6:00 p.m. The Church Where You're J-14-tin Always Welcome

#### **RUSHING REXALL DRUG COMPANY**

Presents

The Iuka Hospital List

**Marvin Adams** Lee Austin **Christine Bawell Arvel Bonds Robert Bendall Flossie Crosby** Walter Crabb Winnie Carr **Beatrice Craft** Earmon Cornelison **James Fowler** Linda Goss Johnny Goode **Maggie Holcomb** Lela Hastings **Elton Hale Maxine Isbell** Suzanne Kyle Lawrence Lambert Frances Laxson **Madine Ledbetter** Mamie Morris **Bill Moorhead Gladys** Post **Eddie Pruitt Katie Puckett Ora Segars Buddy Strickland James Shook Ora Starkey** Katie Stone **Ruby Thompson Mattie Turner** Sarah Ware **Dessa Wilhite James Woodruff** Mattie Grisham **Dona Nunley** Jourdan Wood



FULL GOSPEL FELLOWSHIP Bro. Mike Richardson

PRESBYTERIAN

ALLSBORO CUMBERLAND

BETHANY L.K. Foster

CATHOLIC

ST. MARY'S CATHOLIC Sister Kathleen Dede, S.T.

FULL GOSPEL **MISSION LIGHTHOUSE Bro. John Gwatney** FIRST ASSEMBLY OF GOD **Bro. Lane Voyles JAMES CHAPEL IUKA CHURCH OF GOD** 

**Rev. James Strange** 

STARLIGHT TABERNACLE R.C. & Dorothy Wigginton

CHURCH OF JESUS CHRIST O LATHER DAY SAINTS

Bobby M. Smith, Bishop **Booneville**, MS

INDEPENDENT METHODIST HEBRON

ASSEMBLY OF CHRIST HOUSE OF PRAYER Lelon Owens

SARDIS MISSIONARY

Bro. Phil Dawson	Kenneth White		SARDIS MISSIONARY Bro. John Stockton	
McNATT FORD SALES PHONE 423-3681 IUKA, MS	BROWN INSURANCE AGENCY IUKA, MS	The The Peoples Bank Marter FDIV 423-1835	RUSHING REXALL DRUGS PHONE 423,3629 IUKA, MS	
TOWN & COUNTRY FURNITURE	FIRST AMERICAN NATIONAL BANK	STATE FARM INSURANCE	CURTIS BROTHERS DRUGS PHONE 423-3676 IUKA, MS	
FARM BUREAU INSURANCE PHONE 423-6151 IUKA, MS	CUTSHALL FUNERAL HOME	PAGÉ MOTORS, INC. 104 HWY. 25 NO. IUKA, MS 423-3622		

## Thursday, April 18, 1991 page 11



#### **FBLA Hosts 2nd Annual Talent** Competition

The luka FBLA Chapter will once again host a talent competition that will serve as a preliminary to the 39th Annual Youth Talent Contest at the Mid-South Fair in September. The competition will be Saturday, May 4, 1991, at 7 p.m. in the Howard Auditorium on the luka High School Campus.

The competition is open to anyone helween the ages of 13 and 21 years alage. The categories are Vocal Solo-Female, Vocal Solo-Male, Vocal group, Instrumental Solo, Band/Instrumental Group, Dance Solo, Dance group, Variety Solo, and Variety

Pre-school registration for all kin-

dergarten and new first grade studen-

is attending luka Elementary School

for the 1991-92 school year will be

held Thursday, April 18, at the

According to state law, a student

must be five years of age on or

before September 1 to enter kin-

dergarten and a student entering first

grade must be six years of age on or

Students presently enrolled in the

elementary kindergarten do not need

to pre-register for the first grade

**Art Gallery To** 

**Open In luka** 

The Tishomingo Fine Arts Guild,

Inc., extends a special invitation to

you to join us in our celebration of the

Grand Opening of our new gallery at

the Old Tishomingo County Cour-

thouse, April 27th, 1991, the 4th an-

school

Building from 8:00 a.m. to 4:00 p.m.

elementary

before September 1.

**Pre-Registration For** 

**Juka Elementary** 

Commons

Group. A winner will be selected in each category and there will also be an overall winner. The overall winner is guaranteed an invitation to the Mid-South Fair Competition. A Fair Representative will be present to issue invitations to any other competitors with whom he or she is impressed.

The entry fee is \$5 per single entry and \$10 per group entry. The entry fee and the entry form must be submitted to the luka FBLA Chapter no later than April 30, 1991. Entry forms may be obtained from Beth Byrd or Lana Harrelson. If anyone wishes more information, please call Beth or Lana at 423-3316 between 8 a.m. and 3 p.m.

Pictured, from left, are Casey Murrah, Kimberly Potts, Richy Harrelson, and Carrie Hardwick.

because of already being enrolled.

Each child entering luka Elemen-

tary School this fall must have a cer-

tified copy of his/her birth certificate

and a Certificate of Immunization,

which can be obtained from the

health department or local physician.

Parents do not need these two cer-

tificates to pre-register their children;

however, the forms must be submit-

## Card Of Thanks

The family of Philip L. (Pokey) Stricklen would like to thank the staff at the luka Hospital, Cutshall Funeral Home and more than greatful to Ray South, Larry Green, Brother Terry Harmon and a host of friends and relatives for every heartfelt word and deed done in this time of need.

The Family of

#### Philip Stricklen **IHS PTA To Be** Reorganized

On Tuesday, April 30, 1991, Ms. Bonnie Teater, State PTA President, will be in luka to help us reorganize our high school PTA program. She will be speaking at 7:30 p.m. at the high school cafeteria

Please come and join us for this meeting and help get our high school PTA active again. WE NEED YOUR HELP!!

#### Softball Meeting

There will be a meeting Saturday, April 20th at 11:00 a.m. across the street from the baseball field for girls 7.12 years old who are interested in playing softball. Parents please try to attend this first meeting. For more information call Cheryl Jordan at 423-6663 or Vickie Glasgow at 438-7632.

#### **Girls Softball**

Girls! 4th, 5th, and 6th graders. If you would like to play softball, come to the gazebo at Mineral Spring Park. Time: 10:00 a.m. Date: April 20th Saturday. This is only a meeting to see if enough girls are interested in forming a league in luka. For more information, call Paula Whitlock 423-6274. Or, if you're interested in being a sponsor, please call.

#### "Learn To Fly"

The Belmont Airport support group (BASG) is sponsoring a "Learn To Fly" seminar at the Belmont-Tishomingo County Airport. The seminar will be on April 21, 1991 at 2:00 p.m. at the terminal building. A video entitled "Learn To Fly" by Sportys Pilot Shop will be shown followed by a question and answer period with Hans Pauli, an F.A.A. ce tified flight instructor. Hans, from Haleyville, Alabama has consented to providing flight instruction at the Belmont Airport if there is enough local interest. Tell your friends who might be interested and hope to see you there. For further information contact the BASG at P. O. Box 396, Belmont, MS. 38827 or call the Belmont Airport at 454-9266 and leave a message.

IPD Recovers Stolen Vehicle-A 1987 Chevrolet Camaro Z-28 was recovered by the luka Police Depar-

#### **Revival Services At Tishomingo Baptist**

Tishomingo Baptist church will hold Spring Revival services April 21-25. Services are scheduled for 7 p.m. nightly Sunday through Thursday. Visiting evangelist will be Jim Futral, pastor of Broadmoor Baptist Church in Jackson. Philip Parker, minister of music at Tishomingo Baptist Church, will lead the music. A nursery will be provided each evening. For more information, please call 438-6902. Everyone is invited to attend.

#### Gospel Singing At Mt. Pleasant Church

Mt. Pleasant Church, located about 5 miles west of Tishomingo, will host a gospel singing Saturday night April 20, beginning at 7 o'clock.

Featured singers will be the 'Forgivers' Everyone is invited.

## **Gospel Singing**

The Apostolic Church of Jesus Christ will host a gospel singing Saturday, April 20, beginning at 7:00 p.m. the Ministers Quartet will be the featured singers. The church is located on Highway 72. Everyone is welcome.

#### **Gospel Singing At** Lighthouse Church

There will be a gospel singing on Saturday, April 20, at 7:00 p.m. at the Lighthouse Church, featuring the Masters Quartet from Booneville, MS. There will also be other singers. Everyone is invited to join us.

tment Monday, April 15 on Highway 72 East. The vehicle had been reported stolen from Decatur, AL on the same day. The car had been stripped

#### **Gospel Singing At** Mt. Moriah Baptist

Mt. Moriah Baptist Church will hold its regular third Sunday singing Sunday April 21, beginning at 1:30 p.m.

Guest singers will be the Laymen Quartet of luka.

#### Tishomingo WMU To Hold Meeting April 18

The spring meeting of the Tishomingo Baptist WMU (Womens Missionary Union) will be held April 18, 1991, at 7:00 p.m., at the

of parts, burned, and abandoned, said luka Police Officer Rick Cornelison. Authorities are investigating the incident.

First Baptist Church of Belmont. Rev. Eddie Graves, Southern Baptist Missionary to Chile will be our guest speaker.

Everyone is invited to attend

## Spring Revival

First Missionary Baptist Church will hold spring revival April 22-26. Services will be at 7 p.m. nightly with Rev. Dennis McCoy as speaker. Different choirs will be hosted Monday through Friday. All are invited for an inspirational week in uplifting the Lord.



ted to the shcool before the child can begin school in the fall. If, for any reason, a child cannot be registered at the given time, parents are asked to contact the elementary school office at 423-9290.

## "Jail And Bail"

\$25 you can have your favorite person thrown in the slammer. That's right, thrown in jail in the American Cancer Society's Jail and Bail at the Old Tishomingo Court House on Friday April 19th (9:00, a.m. to 4:00 p.m.).

Here's the chance of a lifetime! For

Participation is completely volun-Willing participants picked up at their home or office by a real off-duty police officer and hauled off to the jail. While behind bars, prisoners will be phoning friends and relatives to raise bail for the fight against cancer. All profits from Jail and Bail will go toward funding the cancer research, patient services and lifesaving education programs of the American Cancer Society.

nual Heritage Day. There will be competitive judging in professional and non-professional in oils, watercolor, mixed media, pastels and acrylics. In competitive entries you will be allowed two entries in each category. Entries must be in place by 8 a.m. Judging will begin at 10 to 11 a.m. Please bring easels for each of your displays. Adults will be charged \$5.00 per enry, children 15 and under will be \$2.00 per entry in each media.

You may call the following for further information: 423-6887 or 427-8286

#### **Revival** At Missionary Baptist

Bethel Missionary Baptist Church Woodall Mountain Rd. will hold revival services April 24-27, at 7 p.m. each evening. Evangelist will be Conan Doyle of Amory. Homecoming will be Sunday morning, April 28 at 10:30 a.m., with burning of the building bank note a special event. unch and singing will follow <sup>nomecoming</sup> services. Everyone is welcome. Please bring a covered

Interested in having someone arrested? Call 423-3484 or 423-1257 or on April 19th 423-1030 or 423-1050.

### **Spring Hill Cemetery Cleaning Sat. April 20**

Saturday, April 20th, has been set aside as cleaning day at the Spring Hill cemetery in preparation for Homecoming which will be April 28th. Spring Hill is located on Hwy 25 S. at Midway. Anyone having loved ones buried at Spring Hill is asked to help with the cleaning. Donations may be mailed to Lillie Hannon, Rt. 1 Box 420, luka, MS 38852 or Zenobia Oaks, Rt. 1, Box 754, luka, MS 38852. In case of rain, cleaning will be on April 27th.

#### **Revival Services**

The First United Pentecostal Church of luka, located at 608 N. Main St. will be having revival services, Thursday and Friday, April 25 & 26, and on Sunday, April 28 continuing through Sunday, May 5. Service will begin at 7:15 each night, with Bro. Jack Burgess, from California doing the preaching.

Bro. Frank Williamson and the church would like to invite everyone to come and worship with us.

Spring Dulcimer Day **Tishomingo State Park** Saturday, April 20, 1991

The 13th Annual Spring Dulcimer Day is scheduled for Saturday, April 20, 1991, at Tishomingo State Park. This event has become a Spring tradition which is held to preserve, teach and promote the dulcimer, one of America's oldest string instruments. This festival is co-sponsored by the Ala-Sippi Dulcimer Society and Tishomingo State Park. During the breaks between performances and throughout the afternoon, people will be available to answer your questions about the dulcimer.

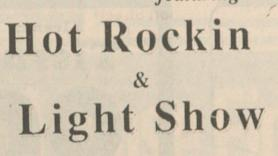
### **Chicken Dinner** April 19

The luka Church of God, 1 mile south on Hwy. 25 will be selling criicken dinners April 19, 11 a.m. until.

Plates will include chicken, potato salad, cole slaw, roll and cake for \$3.50. Eat in or carry out. Phone 423-5206

### L.O. Bishop BBQ

The youth and children of luka Methodist Church will sponsor a L.O. Bishop BBQ on Saturday, April 27 (Heritage Day) from 11:30 until 1:30 p.m. This will be held in the Family Life Center Gym of the Church. Cost will be: Adults · \$5.00, Children, 10 and under - \$3.50. Tickets may be purchased from one of the Methodistyouth or through the church office.





\$

Playing Your Favorites

The Bring Your Own Bottle Club Largest Nightclub in West Tennessee 2000 Sq. Ft. Dance Floor

# **THURSDAY NIGHT - Ladies admitted FREE** FRIDAY NIGHT - In by 7 p.m. FREE In by 8 p.m. 1/2 price, Ladies 1/2 price all night long when you purchase your beverage next door at Diane's Food Mart. SATURDAY - Party Night

Meet Your Friends At The Hottest Club Around They're Already There

Hwy. 45 S. Eastview TN, 5 miles South of Selmer, TN · 12 miles North of Corinth, MS on Hwy. 45 S. - 901-645-4723

Play Pool While You Wait For Your Friends

Party with the elite at

The B.Y.O.B Nightclub **Diane's Food Mart** 

(next door with your favorite beverage.)

Announces The Opening Of The Newest

Better Hearing Through Professional Care

Ime

Beltone Service Center

Beginning Thursday, April 25th and continuing the 2nd and 4th Thursday of each month,

The Beltone Service Center will be located at:

**Edmondson Medical Specialities** 1606 Edmondson Dr. - Iuka, MS (across from Lockheed Aerojet)

FREE Hearing Tests FREE - Clean and Check of any hearing aid Batteries Available







FTY-FIFTH ANNIVERSARY .... there will be a celebration honoring It and Mrs. Vester Howie on their the fifth wedding anniversary at

their home on April 21, 1991 from 2:00 - 4:00 p.m. All friends and relatives are asked to please come by for a visit. No gifts please!

## Mr. and Mrs. Vester Howie 1936 - 1991

#### 55 Years - April 18th

A dashing young man called Slim, om Tennessee came to luka one wautiful spring day, April 18, 1936, to seet his radiant young bride and any her off to Corinth by way of train marry her and to live happily ever fler. The bride was Mattie Faye Mckell, daughter of Mr. and Mrs. Sam Ichiel. The groom was Vester Howie, son of Mr. and Mrs. Jim Howie

The young couple started their life logether in Alcorn County, where the woom worked as a construction worker. Later the couple moved to Tishomingo County, near Midway where they bought a farm and began

Soon they were blessed by the birh of their first child in 1938. This thild was a son whom they named Bobby. He was followed by four wothers, Jerry, Royce, Frankie and ast but surely not least Stanley Gene. They also have two daughters Joan and Janice.

### **Tishomingo News**

By: Willard Strickland Tishomingo friends are sadden to hear of the death of Dexter Loveless. He passed away at the V.A. Hospital in Memphis Saturday Night. His family has our deepest sympathy.

Proud to hear that "Jut" Belue is home from the hospital. We hope he takes care of himself and is soon able to be out and around again.

Mrs. Ruby Berryman, Mrs. Latricia Daniel, Mrs. Marie Jones and Mr. Owen Bullard all attended the 50th wedding anniversary of Jesse and Louise Winstead on Sunday April 7th at the First Baptist Church in Van Cleave, MS. Thats down on the Gulf Coast. The group enjoyed the trip very much

Reports are that Verada Dean is a patient at North Mississippi Medical Hospital in Tupelo. We send get well wishes her way.

Mrs. Orea Starkey is a patient at the luka Hospital very very sick. We pray for Mrs. Starkey too, and hope she is soon better

Vera White spent last Wednesday night in Tupelo visiting David and Liz Langley this was in honor of her birthday and she reported she had a great time

Mr. and Mrs. Ray Byram boarded a plane in Memphis recently for Miami, Fla., for a four day cruise to Bahamas. Then borded the S S Fantasy in return to Miami Monday 8th of April. Staved at the International Hotel. Left Tuesday from Miami back to Memphis. And home to report a very enjoyable time and trip.

John B. Strickland, Willard, Michelle, Katie and Larry Chad visited Eva Mae Strickland late Sunday afternoon. Then made a stop with Edward Jewell, Shirley and Opaline Crouse.

Mrs. Annette House visited with Mr. and Mrs. Edward Thorn, Shirley and Opaline Crouse Sunday.

Mr. Jimmy Nash Phillips of Montgomery Al., spent the week-end with Mr. and Mrs. Hoyt Phillips. Sunday guest of the Phillips were Mr. and Mrs. J.T. Bolding of Muscle Shoals, Al. Hoyt is not well at all and we hope he feels better after seeing a specialist this week.

Mr. and Mrs. Archie Berryman of Memphis was visiting in the Tonni

Mrs. Lucille Aldridge remains in a very bad condition at the Magnolia Hospital in Corinth. We continue to send get well wishes her way.

> In old England, the word "child" referred only to a

LIBRARY RECOGNIZES VOLUN

man Barnett was entertained with a

birthday party and had several friends

The Boggs Chapel Methodist

Church served refreshments Sunday

afternoon at the church, honoring

three members having birthdays in

April and May. They were Bro. Rom-

man Buchanan, Mrs. Opaline Crouse

in April and Mr. Edward Thorn in May.

And in memory of Lloyd Crouse in

May. Others present were Bro.

Rowland Hyde, Miss Louise Puckett,

Miss Eva Mae Strickland, Mrs. Jewell

Tim Cornelius from Las Vegas

spent the week with his mother

'Babi" and sister Judy. All the other

brothers, sisters, relatives and frien-

ds got to gather Saturday night at the

Tishomingo State Park for a fish fry.

Angie Turnner sang for the group of

about thirty (30) people. It was an en-

joyable gathering for those present.

Thorn and Miss Shirley Thorn.

Burnsville

Public

The

to help him enjoy his party.

TEERS...

#### 

## Card of Thanks

The family of Johnny Smith would like to express our deep gratitude to our many friends and relatives for the flowers, food, expressions of sympathy and especially your prayers during our time of sorrow.

Our heartfelt thanks to Cutshall Funeral Home, Bro. James Brown, Raymond Vaughn, Sandra Guice, Mary Bonds, and Paulette Embrey for their personal contributions to a beautiful and comforting memorial service.

God bless each of you, Johnny Smith Family



Library presented rose corsages to Gayle Inlow, Betty Foote, Sue Blankenship, and Kerry Trim for their

#### Pvt. Anthony D. Steele **Completes Basic Training**

Army National Guard Private Anthony D. Steele has completed basic training at Fort Knox, Ky.

During the training, students received instruction in drill and ceremonies, weapons, map reading, tactics, military courtesy, military justice, first aid, and Army history and traditions.

He is the son of Doyce and Margie Steele of Rural Route 1, Golden.

The private is a 1987 graduate of Itawamba Area High School, Fulton.

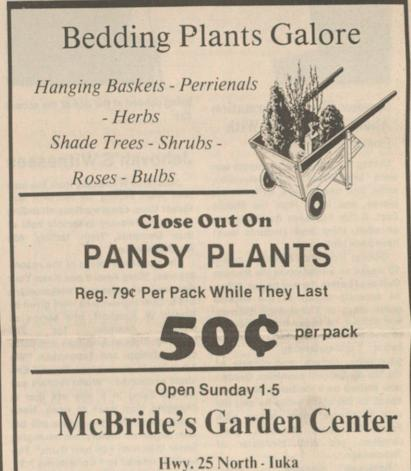
many hours of volunteer work and donations. Flowers by Fancy Flowers of Burnsville

#### **NEMCC Band To Hold Auditions**

Auditions for dancer, flag and feature twirler for the 1991-92 edition of the Northeast Mississippi community College Tiger Marching Band will be held on Saturday, April 20 at 9

Interested persons should report to the Northeast Band Room in Hines Hall. Audition procedure for each position is different.

For additional information contact Northeast band director Ricky Bishop at 728-7751, extension 257.



Ole' U.S.A. Mr. Howie has just celebrated his 84th birthday on April 11, and Mrs. Howie will be 76 December 13. They

are enjoying this week by having all of their children and grandchildren home for a visit. The children of this couple says

good health and to live in the Good

their greatest blessing is having such wonderful, Christian parents to come home to

The couple loves for their friends to drop by anytime to visit.

#### **Public Auction For County Rescue Squad**

Modern Woodmen of America are sponsoring an auction for the Tishomingo County Rescue Squad, Saturday May 4th from 12 noon until 4 p.m., at Funland Skate Center, highway 25 South, luka, MS.

Everyone is invited to come. Anyone wishing to donate merchandise may call James Hill 423-5509; Jim Cella 423-1115; David L. Rice 423-9637; Curtis Blair 423-1819.

Barnett home Saturday. Little Rom-

Between trying to farm and taking tare of these children, Mr. and Mrs. Howie always found time to be active the community, school and church. They have both been leaders in the South Cross Roads Baptist church, Ir. Howie has retired from teaching ecause of health problems, but he Ill serves as an active Deacon. Their alldren have all found churches of Neir own choice, but if a question Concerning the Bible ever arises they ways come home to discuss it with om and Dad. It is an everyday scene see Mr. and Mrs. Howie with a Bible and either all or part of the children gathered around. Their hildren were all active in school sports. Bobby and Joan are graduates <sup>of Holcut</sup> High. The younger ones all graduated from Tishomingo High.

Mr. and Mrs. Howie enjoyed their home and farm. They enjoy watchin-9 their cattle graze in the huge astures on either side of their Nouse. But their greatest joy is being with their grandchildren. These inude: Timothy, Kelvin, Lamar, <sup>Bradley</sup>, Machelle and Seth; two step <sup>grandchildren,</sup> Kimberly and Derrick; The great-grandchild, Brittany Lee and one step-great grandchild licklas; one granddaughter, Lee Ann <sup>harbry</sup>, and her little boy, Wheeler, ave gone on to Heaven to wait for MaMa and PaPa Howie.

When asked what the greatest essings in life are, the couple Ways answers, first of all the gift of ernal life, next being family and



"Bootsie" <sup>ootsie</sup> is looking a wonderful home. <sup>neone</sup> else dumped her <sup>Id left</sup> her to roam. <sup>e has</sup> much love to give <sup>d</sup> kisses galore <sup>fou need</sup> a companion e's one, and more. For More Information Call 423-1027 or 423-2974 homingo County Humane Society Lower Your Power Bill. °9999° Save \$200 MODEL # 26069 Tough 6 horsepower engine. SNAPPER Effortless five-speed on-the-go shifting. Extra smooth cut for a well-manicured lawn. Strong dealer backing for 40 years. Snap-Credit gives you no monthly payments for 90 days. • NO PAYMENT UNTIL OCTOBER SNAPPER. 1991 Anything Less Just Won't Cut It. CHECKOUT THE SNAPPER ADVANTAGE MINIMUM 14 DAY MONEY BACK, GUARANTEE PAYMENT \$25.00 MO. PROTECTION SAME AS Ask Your Dealer For Complete Details **Dewayne's Power Equipment** Hwy. 25 North in luka, MS 38852 (Behind McBride's Meat Market) Phone 601-423-2018 **Open House** April 19th & 20th Friday & Saturday Free Demonstrations On All Equipment at Refreshments Served (Hwy. 25 North in luka Behind McBride's Meat Market)

# A Close Finish.



SNAPPER.



Choose from straight or curved-shaft trimmers. Tap-feed or fixed-line cutting heads available. Durable 21.2, 24.1 or 40.6 cc engines. Edger, metal blade and cultivator attachments available for various models. Ask about our Total Protection Warranty. You provide usual maintenance, we cover full repairs free for two years. No questions asked. Snap-Credit gives you no monthly payments for 90 days.

Ask your dealer for details.

\*At participating dealers.

**Dewayne's Power** Equipment



STUDENTS STUDY MIDDLE EAST Students in Mrs. McAlister's and Mrs. Gann's second grade groups at Tishomingo Elementary School enthusiastically find and identify places that were covered on television and in Lisa Mathis, Amy Nunley, Jennifer Southward, Kim Young, Randy Bridges, Lorie Beth Whitehead, Jessie Green, Grant Gatlin, Adam Hall, Randy Buchanan, Candace Johnson, Lucretia Haley.



Speaker Shares Information About Middle East With Local Students

During the past several months were were bombarded from television, radio, and newspapers, with names, places, and ideas from the Middle East. If this has been frightening to an adult, think how students must have been feeling.

Gordon Robinson of Dallas spend 10 weeks on a mission in the Persian Gulf area before the war began. When he recently talked to the second grade class at Tishomingo Elementary School, he spoke from experience and provided the students with a better understanding of the geography, culture, and climate of the Middle Eastern countries. Gordon was invited as a resource person to speak to the class while he and his wife Stephanie were visiting with Pearl Robinson, Gordon's grandmother, and Nell McAlister of being echoed at the end of the school day.

#### Jehovah'S Witnesses

Jehovah's Witnesses from the luka area were among the fourteen Northeast Miss. congregations attending an annual two-day assembly held at their Memphis, Tenn. facility, 400 North Clevelnad.

The scriptural theme of the assembly was, "Stay Awake and Keep Your Senses," taken from 1 Thessalonians 5: 4-6. Opening remarks were given by Donald W. Emshoff, who serves as district overseer for 225 congregations in Arkansas and parts of Mississippi and Tennessee. "We are living in momentous times," Emshoff exclaimed. "World leaders say we are living in a new era that is changing from week to week. None can predict what the future will be. The pages of history are changing faster than men can turn them." The speaker refered to 1 Corinthians 7:31, "The scene of the world is changing." Emshoff urged listeners to spiritually stay awake.

#### Legal Notice

#### NOTICE OF PUBLIC HEARING

TO THE OWNERS OF THAT PORTION OF THE LAND HEREINAFTER DESCRIBED IN TISHOMINGO COUNTY, MISSISSIPPI:

You are hereby notified that the Board of Supervisors of Tishomingo County, Mississippi, will meet at 10:00 a.m., at the Board of Supervisor's Room in the Tishomingo County Courthouse on May 1, 1991, to resolve the question of the public convenience and necessity of the incorporation of the Tishomingo County Water District and whether it is economically sound and desirable to create said District, and all parties in interest are invited to appear before the Board at that time and express themselves in connection therewith.

You are further notified that the proposed boundaries of the District are as follows:

Begin at the southwest corner of Section 14, Township 7 South, Range 10 East; run north with section line 12,410 feet; thence east for a distance of 2-1/2 miles; thence south for a distance of 3,170 feet to the southeast corner of the N-1/2 of the NW-1/4 of Section 7, Township 7 South, Range 11 East; thence east for a distance of 1-1/2 miles, more or less, to the Mississippi-Alabama State line; thence southwest with said State line for 1-3/4 miles, more or less, to the point where the State line intersects the South line of Section 17, Township 7 South, Range 11 East; thence west with said section for a distance of 3 and 3/4 miles, more or less, to the point of beginning.

Begin at the northeast corner of Section 10, Township 7 South, Range 10 East; thence run west for a distance of 1/2 mile; thence north for a distance of 1-1/4 miles to the northeast corner of the SE-1/4 of the SW-1/4 of Section 34, Township 6 South, Range 10 East; thence west for a distance of 1-3/4 miles; thence south for a distance of 3/4 mile; thence east for a distance of 1/4 mile to the northwest corner of the SW-1/4 of Section 4, Township 7 South, Range 10 East; thence due south for a distance of 2-1/2 miles to the southwest corner of Section 16; thence due east for a distance of 2 miles to the southeast corner of Section 15; thence north for a distance of 2 miles to the point of beginning.

Beginning at the northeast corner of the SE-1/4 of the SE-1/4 of Section 35, Township 5 South, Range 10 East; thence north for a distance of 1.75 miles to the northeast corner of Section 26, Township 5 South, Range 10 East; thence east for a distance of 0.50 miles; thence north 1.00 mile; thence east 1.50 miles to the northeast corner of Section 19, Township 5 South, Range 11 East; thence north 1.00 mile to the northwest corner of Section 17, Township 5 South, Range 11 East; thence east along the section line for a distance of 2.379 miles to the intersection with the Mississippi-Alabama

State line; thence north 7 degrees east (approximately) with the said state line for a distance of approximate-ly 1.534 miles to the north line of the S-1/2 of Section 3, Township 5 South, Range 11 East; thence west for a distance of 4.587 miles to the northwest corner of the SW-1/4 of Section 1, Township 5 South, Range 10 East; thence north for a distance of 1.50 miles to the northeast corner of Section 35, Township 4 South, Range 10 East; thence west with the section line for a dis-tance of 1.75 miles to the northeast corner of the NW-1/4 of the NW-1/4 of Section 34, Township 4 South, Range 10 East; thence south for a distance of 2.00 miles; thence west for a distance of 2.00 miles; thence south for a distance of 1.00 mile; thence east 1.25 miles to the northeast corner of the NW-1/4 of Section 16, Township 5 South, Range 10 East; thence south 0.75 miles; thence east 1.75 miles to the northeast corner of the corporate limits of the Town of Tishomingo, Mississippi, (which is also the northeast corner of the SW-1/4 of the SE-1/4 of Section 14, Township 5 South, Range 10 East); thence south 1.00 mile to the southeast corner of the Town of Tishomingo; thence west for 0.50 miles to the northwest corner of the SE-1/4 of the SE-1/4 of Section 22 (which is a point on the south cor-poration line of the Town of Tishomingo); thence south 2.00 miles to the northwest corner of the SE-1/4 of the SE-1/4 of Section 34; thence run due east for a distance of 1.25 miles with the existing service area boundary of the Dennis Water System to the point of beginning, and all being situated in Tishomingo County, Mississippi.

Beginning at the southeast corner of Section 17, Township 5 South, Range 10 East; thence east 1/4 mile to a point; thence north 1/4 mile to a point; thence west 1-1/4 miles to a point on the west line of Section 17; thence south 3/4 mile to the southwest corner of the northwest 1/4 of Section 20, Township 5 South, Range 10 East; thence east one mile to the southeast corner of the northeast 1/4 of Section 20, Township 5 South, Range 10 East; thence north 1/2 mile to the point of beginning.

# Tishomingo County News - Vidette - Belmont Ne

less, to the south line of Section 22, Township South, Range 11 East; thence run west 1 mile; then run south 1/2 mile; thence run east 1/4 mile; then run south 1 mile; thence run east 1/2 mile; then less, to the Mississippi-Alabama State Line; thence in a southerly direction along said State Line; thence miles, more or less, to the south line of Section mile; thence run south 1/2 mile; thence run west mile; thence run south 1 mile; thence run west mile; thence run south 1 mile; thence run west mile; thence run south 1 mile; thence run west mile; thence run south 1/4 mile; thence run west mile; thence run north 1-3/4 miles; thence run west mile; thence run north 1/4 mile; thence run west mile; thence run north 1/4 mile; thence run west mile; thence run north 1/4 mile; thence run west mile; thence run north 1/4 mile; thence run west mile; thence run north 1/4 mile; thence run west mile; thence run north 1/4 mile; thence run west mile; thence run north 1/4 mile; thence run west mile; thence run north 1/4 mile; thence run west mile; thence run north 1/4 mile; thence run west mile; thence run north 1/4 mile; thence run west mile; thence run north 1/4 mile; thence run west mile; thence run north 1/4 mile; thence run west mile; thence run north 1/4 mile; thence run east mile; thence run north 1/4 mile; thence run east mile; thence run north 1/4 mile; thence run east mile; thence run north 1/4 mile; thence run east mile; thence run north 1/4 mile; thence run east mile; thence run north 1/4 mile; thence run east mile; thence run north 1/4 mile; thence run east mile; thence run north 1/4 mile; thence run east mile; thence run north 1/4 mile; thence run east mile; thence run north 1/4 mile; thence run east mile; thence run north 1/4 mile; thence run east mile; thence run north 1/4 mile; thence run east mile; thence run north 1/4 mile; thence run east mile; thence run north 1/4 mile; thence run east mile; thence run north 1/4 mile; thence run east mile; thence run north 1/4 mile; thence run east mile; thence run north 1/4

Beginning at the southwest corner of Section 7, Tox, ship 4 South, Range 11 East; thence run east 1/4

to a point; thence north 1/2 mile to a point; thence west 1/4 mile; thence south 1/2 mile to a point; thence beginning.

Beginning at the northwest corner of Section 19, Town ship 4 South, Range 11 East; thence run east 1/2 mile to a point; thence south one mile to a point; thence east 1/2 mile to the southeast corner of Section 18 rownship 4 South, Range 11 East; thence south 1/2 mile to a point; thence east 1/2 mile to a point; thence south 1/2 mile to a point; thence west 1/4 mile to point; thence south one mile to a point; thence we 1/4 mile to the southeast corner of Section 31, Town ship 4 South, Range 11 East; thence south 1/4 mile to south 1/2 mile to a point; thence west 1/4 mile to south 1/2 mile to the southeast corner of Section 31, Town 1/4 mile to the southeast corner of Section 31, Town ship 4 South, Range 11 East; thence south 1/4 mile to point; thence west 3/4 mile to a point; thence south 1/2 mile to a point; thence west 1/2 mile to a point thence north 3/4 miles to a point; thence west 1/4 mile to a point; thence north one mile to a point; thence south 1/2 mile to a point; thence north 3/4 mile to point; thence west 1/2 mile to a point; thence north 3/4 mile to a point; thence east one mile to a point thence north 1-1/4 miles to a point of beginning.

The southwest corner of Section 22, Township 4 South Range 10 East, being the point of beginning run theme east for a distance of 1 mile; thence south for a distance of 1/4 mile; east for a distance of 1 mile thence north for a distance of 1/4 mile; thence east for a distance of 1 mile to the southeast corner of Section 24, Township 4 South, Range 10 East; thence north for a distance of 6.14 miles more or less to the corporate limits of the City of Iuka; thence northwest erly along said corporate limits line for a distance of 0.51 miles, more or less; thence south along said corporate limits line for a distance of 1/4 mile, more or less; thence west along said corporate 1 limits line to said corporate limits extended for a distance of 1/1 miles to the northwest corner of Section 26, Township miles; thence west for a distance of 1/2 mile; thence miles; thence west for a distance of 1/2 mile; thence tance of 1/2 mile to the northwest corner of Section 26, Township tance of 1/2 mile to the northwest corner of Section 26, Township south for a distance of 1 mile; thence west for a distance of 10, Township 4 South, Range 10 East; thence south for a distance of south for a distance of 1 mile; thence west for a distance of 1/2 mile to the northwest corner of Section 10, Township 4 South, Range 10 East; thence south for being situated in Tishomingo County, Mississippi.

Beginning at the Southwest corner of Section 11, Towship 7 South, Range 9 East, run thence North 0.25 mile; thence East 1.0 mile; thence South 0.25 mile; thence East 0.50 mile; thence South 0.25 mile; thence West 0.50 mile; thence North 0.125 mile; thence West 0.50 mile; thence North 0.125 mile; thence West 0.50 mile; to the point of beginning.

Beginning at the Northwest corner of Section 11, Torship 6 South, Range 9 East, and run thence East 0.111 miles; thence South 0.125 miles; thence East 0.111 miles; thence South 0.375 miles; thence East 0.111 miles; thence South 0.5 miles to the Southeast corner of Section 11, Township 6 South, Range 9 East; thence West 0.125 miles; thence South 0.5 miles; thence West 0.375 miles; thence South 1.5 miles; thence West 0. miles; thence North 3.0 miles to the point of beginning.

Beginning at the Southwest corner of Section 26, Towship 6 South, Range 9 East, being on the West boundar

of Tishomingo County, Mississippi, and the east bour dary of Prentiss County, Mississippi, and run theme East 1 mile, more or less, to the Southeast corner of said Section; run thence North 1 mile, more or less, to the Northeast corner of said Section; run thence West mile, more or less, to the Northwest corner of said Section and a point on the West boundary of Tishoming County, Mississippi, and the East boundary of Prentis County, Mississippi; and run thence South 1 mile, more or less, with said County boundary line to the South west corner of said Section and the point of beginning all being situated in Tishomingo County, Mississippi.

Tishomingo.

Robinson modeled a Higal (pronounced "high-gall"), the traditional head covering of the Arab people. He also showed the students how the Pakistani head dress differs from that of the Arab people. He described the clothes of the different groups of people in the Middle East.

The students were encouraged to ask questions, respond, and comment while the resource person was in the classroom. They were curious about the Arabian camel. Robinson drew illustrations and answered questions explaining that the onehump camels live in the Arabian desert while two-hump camels live in colder deserts elsewhere. "The camel is a very helpful animal, but can be a mean and nasty creature when it spits on you or bites you," Robinson said.

Robinson taught the children to say "hello" and "goodbye" in Arabic. Quite often now the morning greeting "Kif-hall-ik" can be heard in the classrooms. You may hear "Salam" One of the highlights of the assembly was the "Dedication and Baptism," Saturday morning. Fifteen new Witnesses were baptized.

The 1.205 in attendance heard the Sunday afternoon public address entitled, "Acting Wisely In a Senseless World." Mr. Emshoff said, "The world boasts of great knowledge, material progress and advanced technology. At the most, these are mixed blessings. Millions face starvation; sexually transmitted diseases rage unabated; senseless drug abuse; pursuit of materialism. How can we act wisely in such a senseless environment? We must turn to the source of true wisdom (Proverbs 2:6), reading the Bible daily, not only reading it but meditating on it and applying its counsel. It will help us avoid the problems of this senseless world.'

Beginning at the southeast corner of Section 4, Township 6 South, Range 10 East; thence east 1/2 mile to a point; thence north 1/4 mile to a point; thence west 1-1/2 miles to a point of the west side of said Section 4; thence south 1/4 mile to the southwest corner of Section 4, Township 6 South, Range 10 East; thence west 1/4 mile to a point; thence south one mile to a point; thence east 1-1/4 miles to the southeast corner of Section 9, Township 6 South, Range 10 East; thence north one mile to the point of beginning.

Beginning at the southeast corner of Section 26, Township 5 South, Range 10 East; thence east 1/2 mile to the northeast corner of the northwest 1/4 of Section 36; thence south 1/2 mile to a point; thence east 1/2 mile to the northeast corner of the southeast 1/4 of Section 36, Township 5 South, Range 10 East; thence south 1/2 mile to the southeast corner of Section 36, Township 5 South, Range 10 East; thence east 1/4 mile along the north line of Section 6, Township 6 South, Range 11 East; thence south one mile to a point on the south line of said Section 6; thence west 3/4 mile to the southwest corner of the southeast 1/4 of Section 1, Township 6 South, Range 10 East; thence north one mile to the southeast corner of the southwest 1/4 of Section

36, Township 5 South, Range 10 East; thence west 1/2 mile to the southwest corner of Section 36, Township 5 South, Range 10 East; thence north one mile to a point of beginning.

Beginning at the southeast corner of the NE-1/4 of the SE-1/4 of Section 26, Township 6 South, Range 10 East, run thence north for a distance of 1-3/4 miles to the northeast corner of Section 23; thence east for a distance of 1/4 mile; thence north for a distance of 1 mile; thence west for a distance of 3/4 mile; thence north for a distance of 2-1/4 miles to the northeast corner of the SE-1/4 of the SW-1/4 of Section 35, Township 5 South, Range 10 East; thence west for a distance mile to the northeast corner of the SE-1/4 of the SW-1/4 of Section 34; thence south for a distance of 1-1/4 miles; thence west for a distance of 1/2 mile to the northwest corner of Section 10, Township 6 South, Range 10 East; thence south for a distance of 1 mile; thence west for a distance of 1-1/2 miles to the northwest corner of the NE-1/4 of Section 17; thence south for a distance of 1-1/2 miles to the southwest corner of the NE-1/4 of Section 20; thence east for a distance of 1/2 mile; thence north for a distance of 1/2 mile; thence east for a distance of 1 mile to the northeast corner of Section 21; thence south for a distance of 1-1/2 miles to the southwest corner of the NW-1/4 of Section 27; thence east for a distance of 1 mile to the southeast corner of the NE-1/4 of Section 27; thence south for a distance of 1/4 mile to the north corporate limits of the Town of Belmont, Mississippi; thence east along said corporate limits for a distance of 1 mile to the point of beginning.

Beginning at the southwest corner of the southwest quarter of Section 7, Township 6 South, Range 11 East; thence run north 3/4 mile; thence run east 1 mile; thence run north 1-1/4 miles to the northwest corner of Section 5, Township 6 South, Range 11 East; thence run east 1/4 mile; thence run north 1 mile; thence run west 1-1/4 miles to the southwest corner of Section 30, Township 5 South, Range 11 East; thence run north 1/4 mile; thence run east 1/2 mile; thence run north 3/4 mile; thence run east 1 mile; thence run north 1/2 mile; mile; thence run east 1 mile; thence run north 1/2 mile; thence run east 1 mile; thence run north 1/2 mile; mile; thence run east 1 mile; thence run north 1/2 mile; mile; mile; mile; more or Beginning at the' Northeast corner of the NW-1/4 of the NW-1/4 of Section 23, Township 3 South, Range 9 East run thence South 3.50 miles; thence West 1.25 miles the Southwest corner of the NW-1/4 of Section 3, Town ship 4 South, Range 9 East; thence South 0.50 miles thence West 1.0 mile to the Southwest corner of Section 4; thence North 1.0 mile; thence East 0.50 miles to the Southwest corner of the SE-1/4 of Section 33, Townshi 3 South, Range 9 East; thence North 0.50 miles; there East 0.50 miles to the Northeast corner of the SEof said Section 33; thence North 1.0 mile; thence West 1.0 mile to the Southwest corner of West 1.0 mile the Southwest corner of the NW-1/4 of Section 23; thence North 1.50 miles; thence East 2.25 miles to the Northeast corner of the NW-1/4 of Section 23, the point of beginning.

Beginning at the Northwest corner of Section 2, Town ship 5 South, Range 9 East, run thence East 3.0 milet thence South 1.5 miles; thence West 2.0 miles; then South 0.50 mile; thence West 1.0 mile; thence North 2 miles to the point of beginning.

Beginning at the Southwest corner of Section 33, Township 3 South, Range 9 East, run thence North 1.8 miles; thence East 1.0 mile; thence South 1.0 mile; thence West 0.50 mile; thence South .50 mile; thence West 0.50 mile to the point of beginning.

Beginning at the Southwest corner of Section 33, Tovis ship 3 South, Range 9 East, run thence East 0.50 mile thence North 0.50 mile; thence West 0.50 mile; then South 0.50 mile to the point of beginning.

Beginning at the Southwest corner of Section 35, Township 4 South, Range 9 East, run thence East 1.25 mile; thence North 0.75 mile; thence West 0.75 mile; thence North 0.75 mile; thence West 0.50 mile; thence Sout 1.50 miles to the point of beginning.

Beginning at the Southwest corner of Section 10, Tornship 4 South, Range 9 East; thence North 7,920 feet thence East 6,600 feet; thence South 7,920 feet; then West 6,600 feet to the point of beginning.

ALSO: Beginning at the Southwest corner of Section Township 4 South, Range 9 East, thence East 5,280 feet thence North 2,640 feet; thence West 5,280 feet; then South 2,640 feet to the point of beginning.

ALSO: Beginning at the Southwest corner of Section Township 3 South, Range 9 East, thence East 1,320 feet thence North 2,640 feet; thence West 2,640 feet; thence South 2,640 feet; thence East 1,320 feet to the of beginning. Parcels No. 1, 2, and 3, all being star ated in Tishomingo County, Mississippi.

Beginning at a point, said point being the point of intersection of the north shore line of Pickwick is and the Tennessee-Mississippi State Line; run there a westerly direction with the meanders of said shar line a distance of 18,300 feet more or less to a point in aforementioned state line; run thence west with shar in a westerly direction along the meanders of afore shoreline 8,600 feet more or less to a point; run tessi said state line; run thence west with state said state line; run thence west with state said state line; run thence west with state state line; run thence west with state said state line; run thence west with state



distance of 900 feet more or less to aforesaid shore distance of storiet more or less to aforesaid shore-line; run thence in a westerly direction with shoreline 3,100 feet more or less to a point in Tennessee-Missis-sippi State Line; run thence East with state line a sippi cance of 14,100 feet more or less to the line a 3,10° State Line; Fun thence East with state line a sippi state of 14,100 feet more or less to the point of distance of 14,100 feet more or less to the point of beg and 17, Township 1 South, Range 10 East, Tishomingo 16, are Mississippi.

peginning at the Northeast corner of the Northwest quarter of the Northwest quarter of Section 22, Town-ship a point on the West boundary of the Town of ippi, and run thence West 1/4 mile to the Northsippl, a point on thence west boundary of tishomingo, and run thence West 1/4 mile to rishomingo, and run thence west 1/4 mile to the North-west corner of said section; thence South 1/4 mile; thence West 3/4 mile; thence South 2 miles to the southeast corner of the Northwest quarter of the Northsoutheast quarter of Section 33, Township 5 South, Range 10 the Southwest quarter of Section 5, Township 6 South, Range Northwest; thence East 1/2 mile: thence Northwest for the section of the section Northwest thence East 1/2 mile; thence North 1/2 mile; thence North 1/2 mile; 10 east; thence 3/4 mile; thence North 1/2 mile; thence East 3/4 mile; thence North 1/4 mile; thence gast 1/4 mile; thence North 1/2 mile; thence East 1/2Fast 1/2 mile; thence East 1/2 gile to the Northeast corner of Section 33, Township 5 South, Range 10 East; thence East 3/8 mile; thence South, 1/2 mile; thence West 3/8 mile; thence North 1/4 mile; thence North 1/4 North 1/2 mile; thence West 1/4 mile; thence North 1/4 mile; thence East 1/2 mile to the Northeast corner of the thence for the Southwest thence parter of the Southwest quarter of Section Northwest jup 5 South, Range 10 East, a point on the 22, boundary of the Town of Tishomingo; thence North west ile along said boundary to the  $\frac{1}{1/2}$  mile along said boundary to the point of beginning.

Beginning at a point that is 775.50 feet South of the perimits corner of the Northeast quarter of Section Northeast South, Range 10 East, run thence North 13, Township in the set and the set, run thence North 85 degrees 13 minutes West 396.00 feet; thence North 84 ag degrees 00 minutes West 231.00 feet; thence North 84 degrees 10 minutes West 165.00 feet; thence North 85 degrees 10 minutes West 165.00 feet; thence North 85 degrees 55 minutes West 231.00 feet; thence North 85 degrees 40 minutes West 231.00 feet; thence North 87 degrees 40 minutes West 165.00 feet; thence North 87 degrees 40 minutes West 165.00 feet; thence North 77 degrees 30 minutes West 198.00 feet; thence North 77 degrees 15 minutes West 200 feet; thence North 77 degrees 15 minutes West 99.00 feet; thence North 77 degrees 15 minutes West 99.00 feet; thence South 1353.00 feet; thence East 767.25 feet; thence South thence South 660.00 feet; thence East 325.25 feet; thence North feet; thence West 70.00 feet; thence North 458.00 455.00 feet; thence East 512.00 feet; thence North 330.00 feet; thence East 512.00 feet; thence North 1076.50 feet to the point of beginning, and all being ituated in Tishomingo County, Mississippi.

Beginning at the Southwest corner of Section 7, Town-ship 2 South, Range 11 East, run thence South 3.50 miles to the Southeast corner of the Northeast quarter of Section 36, Township 2 South, Range 10 East; thence West 2.0 miles; thence North 4.50 miles to the Northwest corner of Section 11; thence West 1/8 of a mile; thence North 1.0 mile; thence East 1/8 of a mile to the Northeast corner of Section 3; thence North 2.0 miles; thence East approximately 2.0 miles to the Westerly shore line of Pickwick Lake; thence Southeasterly along the Westerly shore line of said lake to its intersec-tion with the South line of Section 7, Township 2 South, Range 11 East; thence West along said South line approximately 0.90 miles to the Southwest corner of said Section 7, the point of beginning and all being situated in Tishomingo County, Mississippi.

The point of beginning is the Northwest corner of Section 18, Township 2 South, Range 10 East, thence run Fast for a distance of approximately 4900 feet to the highwater mark of Pickwick Lake; thence in a Southerly direction for a distance of approximately one mile to the intersection of the highwater line of Pickwick Lake with the South boundary line of Section 18, Township 2 South, Range 10 East; thence West with said section line for a distance of approximately 4000 feet to the Southwest corner of Section 18; thence North with the section line to the point of beginning, all being situated in Tishomingo County, Mississippi.

Beginning at the Northwest corner of Section 8, Township 2 South, Range 10 East, and run thence North 1.0 miles; thence West 1.0 miles; thence South 1.5 miles; thence East 1.0 miles; thence North 0.5 miles to the point of beginning, all being situated in Tishomingo County, Mississippi.

Beginning at the Northeast corner of the Northwest quarter of Section 13, Township 2 South, Range 9 East, and run thence West 1.25 miles; thence South 0.75 miles; thence East 0.25 miles; thence South 0.25 miles; thence West 1.25 miles; thence North 0.25 miles; thence West 0.5 miles; thence South 0.75 miles; thence East 0.25 miles; thence South 0.75 miles; thence West 0.25 miles; thence South 0.25 miles; thence West 0.5 miles; thence South 0.75 miles; thence East 0.5 miles; thence North 0.5 miles; thence East 0.50 miles; thence North 0.25 miles; thence East 0.25 miles; thence North 0.5 miles; thence East 1.5 miles; thence North 0.5 miles; thence East 0.5 miles; thence North 1.5 miles to the point of beginning, all being situated in Tishomingo County, Mississippi.

of beginning and all being situated in Tishomingo County, Mississippi.

Beginning at the Northwest corner of Section 17, Township 1 South, Range 10 East, also being a point on the Tennessee-Mississippi State line, thence East along said state line 2.0 miles; thence South approximately 0.60 miles to the Southwest corner of Section 15; thence East approximately 2.40 miles to the Westerly shore line of Pickwick Lake; thence Southeasterly along said shore line to the South line of Section 24; thence Westerly approximately 2.0 miles to the Southwest corner of Section 23; thence South 2.0 miles; thence West 1/8 of a mile; thence South 1.0 mile; thence East 1/8 of a mile to the Northwest corner of Section 11, Township 2 South, Range 10 East; thence South 4.50 miles; thence East 2.0 miles to the Northeast corner of the Southeast quarter of Section 36; thence South 1.25 miles; thence West 1.0 mile to the Northwest corner of the Southwest guarter of the Southwest guarter of Section 1, Township 3 South, Range 10 East; thence South 0.25 miles; thence West 1.0 mile to the Southwest corner of Section 2; thence North 1.0 mile; thence West 0.50 miles to the Southwest corner of the Southeast guarter of Section 34, Township 2 South, Range 10 East; thence North 1.0 mile; thence West 0.50 miles to the Southwest corner of Section 27; thence North 1.0 mile; thence West 0.50 miles to the Southwest corner of the Southeast guarter of Section 21; thence North 1.0 mile; thence West 3.0 miles to the Southwest corner of the Southeast quarter of Section 13, Township 2 South, Range 9 East; thence North 1.0 mile; thence East 0.50 miles, to the Northeast corner of Section 13; thence North 0.50 miles; thence East 1.0 mile to the Northeast corner of the Southeast guarter of Section 7, Township 2 South, Range 10 East; thence North 0.50 miles; thence East 0.50 miles to the Northeast corner of the Northwest quarter of Section 8; thence North 1.0 mile; thence East 0.50 miles to the Northeast corner of Section 5; thence North 3.0 miles; thence West 1.0 mile to the Southwest corner of Section 17, Township 1 South, Range 10 East; thence North approximately 0.50 miles to the Northwest corner of Section 17, the point of begin-ning and all being situated in Tishomingo County, Mississippi.

Beginning at the Southeast corner of the Northeast quarter of Section 18, Township 3 South, Range 11 East; thence run West 660 feet; thence North 2640 feet; thence East 660 feet to the Southeast corner of Section Range 11 East; thence North 1320 7, Township 3 South, feet; thence West 1320 feet; thence North 2640 feet; thence East 2640 feet; thence North one mile; thence East 3960 feet; thence North 1320 feet to the Northwest corner of the Northwest quarter of Section 4, Township 3 South, Range 11 East; thence East 1320 feet; thence North 1320 feet; thence East 1320 feet; thence North 3960 feet to the Northwest corner of the Northeast quarter of Section 33, Township 2 South, Range 11 East; thence East 1320 feet; thence North 1320 feet; thence East 1320 feet; thence North 1320 feet to the Northwest corner of the Southwest guarter of Section 27, Township 2 South, Range 11 East; thence East 1320 feet; thence North 1320 feet; thence East 1320 feet; thence North 1320 feet to the Northwest corner of the Northeast quarter of Section 27, Township 2 South, Range 11 East;

thence East 2640 feet to the Northeast corner of the Northeast guarter of Section 27, Township 2 South, Range 11 East; thence North 3100 feet, more or less, to the South shores of Pickwick Lake; thence in . a Southeasterly and Southwesterly direction with the South and West shores of Pickwick Lake to its intersection with the North boundary line of Section 35, Township 2 South, Range 11 East; thence run West 2640 feet, more or less, to the Southeast corner of the Southeast quarter of Section 27, Township 2 South, Range 11 West; thence North 1320 feet; thence West 3960 feet; thence South 2640 feet; thence West 1320 feet; thence South 3960 feet to the Southeast corner of the Southeast guarter of Section 33, Township 2 South, Range 11 West; thence West 1320 feet; thence South 2640 feet; thence West 2640 feet; thence South 1320 feet; thence West 2640 feet; thence South 1-1/4 miles to the Southeast corner of the West one-half of the Southeast quarter of Section 8, Township 3 South, Range 11 West; thence West 2640 feet; thence South 3960 feet; thence East 1320 feet; thence South 2640 feet; thence East 1-1/4 miles; thence North 1320 feet; thence East 1320 feet to the Northeast corner of the Northeast quarter of Section 21, Township 3 South, Range 11 West; thence North 1320 feet; thence East 1320 feet; thence North 1320 feet; thence East 1320 feet; to the center of Section 15, Township 3 South, Range 11 West; thence North 1320 feet; thence East 3600 feet, more or less, to the West shores of Pickwick Lake; thence in a Southeasterly direction with the West shores of said Pickwick Lake 5000 feet, more'or less, to its intersection with the Mississippi and Alabama State line; thence in a Southwesterly direction with said Mississippi and Alabama State line 1000 feet, more or less, to the South boundary line of the North one-half of the Northeast quarter of Section 23, Township 3 South, Range 11 West; thence West 1500 feet; thence North 1320 feet; thence West 2000 feet, more or less, to the Northwest corner quarter of Section 23, Township 3 Northwest the of South, Range 11 West; thence continue West along the North boundary line of Section 22, Township 3 South, Range 11 West, 3960 feet; thence South 1900 feet; thence East 3960 feet to the East boundary line of Section 22, Township 3 South, Range 11 West; theace South to the Southeast corner of Section 22, Township 3 South, Range 11 West; thence continue West one mile to the Southeast corner of Section 21, Township 3 South, Range 11 West; thence South 2640 feet; to the Southeast corner of the Northeast quarter of Section 28, Township 3 South, Range 11 West; thence West 3960 feet; thence South 2640 feet; thence West 1320 feet to the Southeast corner of Section 29, Township 3 South, Range 11 West; thence in a Northwesterly direction with the meanderings of the Southern Railroad to a point that is 660 feet perpendicular to the East boundary line of Section 29, Township 3 South, Range 11 West; thence North 2000 feet, more or less, to the North boundary line of the Southeast quarter of Section 29, Township 3 South, Range 11 West; thence run East 660 feet to the Southeast corner of the Northeast guarter of Section 29, Township 3 South, Range 11 West; thence North 2640 feet Northeast corner of Section 29, Township 3 to the South, Range 11 West; thence West along the North boundary line of Section 29, Township 3 South, Range 11 West 4800 feet, more or less, to its intersection with the Southern Railroad; thence in a Northwesterly direction with said railroad to its intersection with the West boundary line of Section 20, Township 3 South, Range 11 West; thence North 4400 feet, more or less, West boundary line of said Section 20, Townalong the ship 3 South, Range 11 West, to the Northwest corner of Section 20, Township 3 South, Range 11 West; thence Section 20, continue North along the West boundary line of Section 17, Township 3 South, Range 11 West, 2640 feet to the Southeast corner of the Northeast guarter of Section 18, Township 3 South, Range 11 West, to the point of beginning, and all being situated in Tishomingo County, Mississippi. Beginning at the Southwest corner of the Northwest guarter of Section 18, Township 4 South, Range 11 East, Tishomingo County, Mississippi; thence run North 1/2 mile to the Northwest corner of said section; thence run East 1/4 mile; thence run North 1/2 mile; thence run West 1/4 mile; thence run North 3 miles to the Northwest corner of the Southwest 1/4 of Section 30, Township 3 South, Range 11 East; thence run East 3200 feet; thence run North 1,500 feet; thence run East 2,800 feet, more or less, to the West right-of-way line of the Southern Railroad; thence run in a Southeasterly direction along the West right-of-way line of said railroad to its intersection with the East line of the West 1/2 of the West 1/2 of Section 29, Township 3 Range 11 East; thence run South to the South South, line of Section 29, Township 3 South, Range 11 East; thence run East 1/4 mile to the Northeast corner of the West 1/2 of Section 32, Township 3 South, Range 11 East; thence run South 1.0 mile; thence run East 1/2 mile to the Northeast corner of Section 5, Township 4, Range 11 East; thence run South 1/2 mile; thence run East 1/2 mile to the center of Section 4, Township 4, Range 11 East; thence run South 1/4 mile; thence run 1/2 mile; thence run South 1/4 mile to the North east corner of Section 9, Township 4 South, Range 11 East; thence run West 3/4 mile; thence run South 1-1/4 miles; thence run East 1-1/4 miles; thence run South 3/4 mile to the Southeast corner of the Southwest 1/4 of Section 15, Township 4 South, Range 11 East; thence run West 3/4 mile; thence run South 1/2 mile; thence run East 1/4 mile; thence run South 1/2 mile to the Southeast corner of Section 21, Township 4 South, Range 11 East; thence run West 1 mile to the Southwest corner of Section 21, Township 4 South, Range 11 East; thence

run North 1/2 mile; thence run West 1/4 mile; thence run North 1 mile; thence run West 1-3/4 miles to the point of beginning.

Beginning at - the Southwest corner of Section 20, Township 4 South, Range 10 East, of Tishomingo County, Mississippi; thence run North 3/4 mile; thence run East 3/4 mile; thence run South 2-3/4 miles to the South line of Section 32, Township 4 South, Range 10 East; thence run West 1.0 mile; thence run North 2.0 miles; thence run East 1/4 mile to the point of beginning.

Beginning at the Southeast corner of the Northeast 1/4 of Section 34, Township 3 South, Range 10 East, Tishomingo County, Mississippi; thence run West 3/4 mile; thence run North 3/4 mile; thence run East 3/4 mile; thence run South 3/4 mile to the point of beginning.

Beginning at the Northwest corner of the Northeast quarter, Section 23, Township 3 South, Range 10 East;

run West one mile to the Southwest corner of the Southeast quarter, Section 15, Township 3 South, Range 10 East; from thence run North a distance of one-half mile to the center of Section 15, Township 3 South, Range 10 East; from thence run 0.25 miles West; from thence run 1/2 mile South to the Southeast corner of the Southwest quarter of the Southwest guarter of Section 15, Township 3 South, Range 10 East; from thence run West for 0.75 miles to the Southwest corner of the Southeast quarter of Section 16, Township 3 South, Range 10 East; from thence run North for 0.25 miles to the Northeast corner of the Southeast quarter of the Southwest quar-ter of Section ,16, Township 3 South, Range 10 East; from thence run West for one mile to the Northwest the Northwest guarter of the Southeast guarcorner of ter, Section 17, Township 3 South, Range 10 East; from thence run North for 0.25 miles to the center of Section 17, Township 3 South, Range 10 East; from thence.run West for a distance of 0.75 miles to the Northwest corner of the Northeast guarter of the Southeast quarter of Section 18, Township 3 South, Range 10 East; from thence run North for 0.50 miles to the Northwest corner of the Northeast guarter of the Northeast quarter of Section 18, Township 3 South, Range 10 East; from thence run West for a distance of 0.25 miles to the Northwest corner of the Northeast quarter of Section 18, Township 3 South, Range 10 East; from thence run North for a distance of 0.50 miles to the center of Section 7, Township 3 South, Range 10 East; from thence run West for a distance of 0.25 miles to the Northwest corner of the Northeast quarter of the Southwest corner of the Northeast quarter of the Southeast of 2.5 miles to Southwest guarter of Section 7, Township 3 South, Range 10 East; from thence run South for 0.50 miles to the Southwest corner of the Southeast quarter of the Southwest quarter, Section 7, Township 3 South, Range 10 East; from thence run 0.25 miles West to the Northwest corner of Section 18, Township 3 South, Range 10 East; from thence run South for a distance of one mile to the Southwest corner of Section 18, Township 3 South, Range 10 East; from thence run West for 0.50 miles to the Northwest corner of the East one-half of Section 24 Township 3 South, Range 9 East; from thence run South for one mile to the Southwest corner of the East one-half of Section 24, Township 3 South, Range 9 East; from thence run East for 2.25 miles to the Northwest corner of the Northeast guarter of the Northeast guarter, Section 29, Township 3 South, Range 10 East; from thence run South for 0.25 miles to the Southwest corner of the Northeast guarter of the Northeast guarter of Section 29, Township 3 South, Range 10 East; from thence run West for 0.50 miles to the Northeast corner of the Southwest quarter of the Northwest quarter of Section 29, Township 3 South, Range 10 East; from thence run South for 0.25 miles to the Southeast cor-ner of the Southwest quarter of the Northwest quarter of Section 29, Township 3 South, Range 10 East; thence West 0.25 miles to the Northwest corner of the Southwest quarter of Section 29, Township 3 South, Range 10 East; thence run South for 0.25 miles to the Southwest corner of the Northwest guarter of the Southwest guarter of Section 29, Township 3 South, Range 10 East; a distance of 0.50 miles to the thence run West for Northwest corner of the Southwest quarter of the South-west quarter of the Southeast quarter of Section 30, Township 3 South, Range 10 East; thence South for a distance of 1.25 miles to the Southwest corner of the East one-half of Section 31, Township 3 South, Range 10 East; thence East for a distance of 0.25 miles to the Northwest corner of the Northeast guarter of the Northeast quarter of Section 6, Township 4 South, Range 10 East; thence South for a distance of 0.75 miles to the Northwest corner of the Southeast guarter of the Southeast quarter of Section 31, Township 4 South, Range 10 East; thence East for a distance of 1.25 miles to the Northeast corner of the Southeast quarter of the South-east quarter of Section 5, Township 4 South, Range 10 thence North for one mile to the Northeast corner East: the Southeast quarter of the Southeast quarter, ction 32. Township 3 South, Range 10 East; thence of Section 32. Township West for one mile, to the Northwest corner of the Southwest quarter of the Southwest quarter of Section 32, Township 3 South, Range 10 East; thence North for 0.75 miles to the Northwest corner of Section 32, Township 3 South, Range 10 East; thence West 0.50 miles to the Southeast corner of the Southwest guarter of Section 29, Township' 3 South, Range 10 East; thence North 0.50 miles to the center of Section 29, Township 3 South, Range 10 East; thence East 0.50 miles to the Northeast corner of the Southeast guarter of Section 29, Township 3 South, Range 10 East; thence North for 0.50 miles to the Northeast corner of Section 29, Township 3 South, Range 10 East; thence East 0.50 miles to the Southeast corner of the Southwest guarter of Section 21, Township 3 South. Range 10 East: thence North 0.50 miles to the center of Section 21, Township 3 South, Range 10 East; thence East 2.00 miles to the center of Section 23, Township 3 South, Range 10 East; thence North 0.50 miles to the Northwest corner of the East one-half of Section 23, Township 3 South, Range 10 East and the point of beginning, all lying nd being situated in Tishomingo County, Mississippi.

Beginning at the Northeast corner of Section 11, Township 3 South, Range 10 East, run thence West with sec-tion line for a distance of 660 feet; thence due South for a distance of 3476 feet (to a point 660 feet due west of the Northwest corner of the city limits of luka); thence due East for a distance of 660 feet; thence North 86 degrees 45 minutes East with North corporation line of Iuka for a distance of 2644 feet at

a point on the East line of the Southwest quarter of Section 13, Township 3 South, Range 10 East; thence North 4781 feet to the Northeast corner of the South-east quarter of the Southwest quarter of Section 1, Township 3 South, Range 10 East; thence due West for 1/2 mile to the section line between Sections 1 and 2; thence due South with said section line for a distance of 1320 feet to the point of beginning and all being situated in Tishomingo County, Mississippi.

Beginning at the Northwest corner of Section 28, Township 2 South, Range 10 East, and run thence North 1.0 mile; thence East 0.75 mile; thence North 0.25 mile; thence East 0.25 mile; thence South 0.5 mile; thence Bast 0.75 mile; thence South 0.75 mile; thence West 0.25 mile; thence South 0.25 mile; thence West 0.25 Mile; thence South 1.25 miles; thence East 0.25 mile; thence South 0.25 mile; thence East 0.25 mile; thence North 0.25 mile; thence East 0.25 mile; thence North 0.625 mile; thence East 0.375 mile; thence South 0.125 0.125 mile; thence East 0.125 mile; thence South 2.25 there; thence East 0.25 mile; thence South 0.5 mile; thence East 0.25 mile; thence South 0.5 mile; thence West 0.25 mile; thence North 0.25 mile; thence West 0.5 mile; thence North 0.5 mile; thence West 1.75 mile; thence North 0.5 mile; thence West 1.75 Mile; thence North 0.5 mile; thence East 0.25 mile; thence North 0.5 mile; thence East 0.5 mile; thence North 0.5 mile; thence West 1.0 mile; thence North 0.25 mile; thence West 1.0 mile; North 1.25 miles; Mile; thence West 0.75 mile; thence North 1.25 miles; thence East 0.75 mile; thence not of beginning and all has for the point of beginning and all being situated in Tishomingo County, Mississippi.

Beginning at the Northwest corner of Section 20, Township 2 South, Range 10 East, and run thence North 0.5 miles; thence East 2.0 miles; thence South 0.25 miles; thence West 0.25 miles; thence South 0.25 miles; thence West 0.75 miles to the Northwest corner of Section 21, Township <sup>township</sup> 2 South, Range 10 East; thence South 1.0 mile; thence West 0.75 mile; thence South 1.5 miles; thence West 1.25 miles; thence East <sup>16</sup>st 1.0 miles; thence North 2.5 miles; thence East <sup>0.75</sup> mile to the point of beginning, Tishomingo County, <sup>41</sup>ssissing: Mississippi.

Beginning at the Southeast corner of Section 16, Township 4 South, Range 10 East, and run thence North with the East boundary of Section 16, and with the East boundary of the Northeast corner of the Boundary of Section 10, and corner of the South or of Section 9 to the Northeast corner of the South of Section 9; <sup>outh</sup> one-half of the South one-half of said Section 9; Nence run West with the North line of the South onehalf of the South one-half of said Section 9, Section and Section 7 to Northwest corner of the Southeast the Southeast quarter of said Section 7; thence run South with the West line of the East one-half of the East one-half of said Section 7, Section 18 of the East one-half of said Section 7, Section 18, and Section 19 to the Southwest corner of the Northeast quarter of the Northeast quarter of said Section 19; thence run East with the South line of the North one-half of the North one-half of said Section 19 North one-half of the North one-half of said Section 19 and Section 20 to the Southwest corner of the Northeast quarter of said Section 20; Quarter of the Northeast quarter of said Section 20; thence run South with the West line of the East one-half of the South with the Card Section 20 and Secthe East one-half of said Section 20 and Section 29 to a point on the South boundary of, said Sec- $S_{ect}$  29; thence run East with the South boundary of said Section 29 and Section 28 to the center line of said  $S_{ect}$  and Section 28 to the center line of said thence run North with the center line of <sup>said</sup> Section 28; thence run North with the cent the North bound Section 28 and Section 21, to a point on the North

 $b_{oundary}$  of said Section 21; thence run East with the  $l_{i_{he}}$  dividing Section 21 and Section 16, to the point

Beginning at the Northwest corner of the Southeast quarter of Section 28, Township 3 South, Range 11 East, run thence East 0.75 mile; thence South - 0.50 mile; thence East 0.25 mile; thence South 0.25 mile; thence East 0.25 mile; thence South to the Southern Railroad; thence Westerly along said Railroad to the West line of Section 34, Township 3 South, Range 11 East; thence North to the Northeast corner of the Southeast guarter of the Northeast quarter of Section 33, Township 3 South, Range 11 East; thence West 0.50 mile; thence North 0.75 mile to the point of beginning.

Beginning at the Northwest corner of the Northeast quarter of the Northwest quarter of Section 17, Township 3 South, Range 11 East; run thence East 0.50 mile; thence North 0.50 mile; thence East 2.25 mile; thence North 0.75 mile; thence East to the Mississippi State Line; thence South along said state line to the water line of Pickwick Lake; thence Southwesterly along said water line to the North line of the South 3/4 of the South one-half of Section 10, Township 3 South, Range 11 East, run thence West to the West line of said Section 10; thence South 0.375 miles; thence West 1.75 miles; thence North 0.25 mile; to the point of beginning. The above two parcels being situated in Tishomingo County, Mississippi.

Beginning at the point of intersection of Little Yellow Creek and the east boundary line of Section 8, Township 2 South, Range 9 East; thence continuing in a northeasterly direction along the meanderings of said creek to its intersection with the Southern Railroad, which

point is in the Southwest guarter of Section 34, Township 2 South, Range 9 East, in Tishomingo County, Mississippi; thence continuing along said railroad in a northwesterly direction crossing an asphalt road some south of the New Liberty Baptist Church; 1/8 mile thence continuing in a westerly direction with said Southern Railroad to its intersection with the Tishomingo-Alcorn County line where said railroad enters into Section 32, Township 2 South, Range 9 East.

LESS AND EXCEPT: That real property contained within the official corporate boundaries of the municipalities of Iuka, Burnsville, Tishomingo, and Belmont.

This the 9th day of April, 1991.

D. W. McKee, President **Tishomingo County Board of Supervisors** Given under my hand and official seal of office this the 9th day of April. 1991.

> Hayden Ables, Clerk **Tishomingo County Board of Supervisors**

A-11-18-25-chg

#### Legal Notice

TRUSTEE'S NOTICE OF SALE STATE OF MISSISSIPPI COUNTY OF TISHOMINGO

WHEREAS, on January 26, 1990, Randy Solomon executed a Deed of Trust of J. Barry Finch, Trustee for the benefit of First American National Bank, which said Deed of Trust is now on record in the Office of the Chancery Clerk of Tishomingo County, Mississippi, at luka, Mississippi, in Book 136, page 578, of the records of Deeds of Trust of said county; and

WHEREAS, default having been made in the payment of the indebtedness secured by said Deed of Trust and the holder of the Note and Deed of Trust having requested the undersigned Trustee so to do, I will, on the 3rd day of May, 1991, offer for sale at public outcry and sell during legal hours, being between the hours of 11:00 a.m. and 4:00 p.m., at the east front door of the Tishomingo County Courthouse in luka, Tishomingo County, Mississippi for cash to the highest and best bidder, the following described property situated in Tishomingo County, Mississippi, more particularly described as follows, to-wit:

Part of the NW 1/4 of Section 1, Township 7, Range 10 East, beginning at the northwest corner of said quarter section; thence run south on the west boundary thereof 50 rods; thence run east 28 rods to a steel stake; thence run south 182 feet to the point of beginning hereof; thence run east 290 feet to a steel stake; thence run south 150 feet to a steel stake; thence run west 290 feet to a steel stake; thence run north 150 feet to the point of beginning, containing 1.00 acre, more or less.

LESS AND EXCEPT: Part of the NW 1/4 of Section 1, Township 7, Range 10 East, beginning at the northwest corner of said quarter section; thence run south 825 feet; thence run east 462 feet; thence run south 242 feet to the point of beginning hereof; thence run east 150 feet; thence run south 90 feet; thence run west 150 feet; thence run north 90 feet to the point of beginning, containing 0.3099 acre, more or less.

I will convey only such title as is vested in me as Trustee.

WITNESS my signature, this 9th day of April, 1991

> /s/ J. Barry Finch, Trustee A-11-18-25-M-2-C

#### Legal Notice

STATE BID CONTRACT ADVERTISEMENT FOR BIDS Sealed bids for the following will be received: One 1991 Ford Explorer White Air-Conditioner Two door **Power Steering Power Brakes** Automatic Transmission **Big V-6 Engine** AM-FM Stereo with Cassette

#### Legal Notice

IN THE CHANCERY COURT OF TISHOMINGO COUNTY, MISSISSIPPI

ESTATE OF JOHN R. (JOHNNY) SMITH, NO. 11.707 DECEASED

NOTICE TO CREDITORS Letters Testamentary having been granted on the 15th day of April, 1991, by the Chancery Court of Tishomingo County, Mississippi to the undersigned Executor of the Estate of John R. (Johnny) Smith, Deceased, notice is hereby given to all persons having claims against said estate to present the same to the Clerk of this Court for probate and registration according to law, within ninety (90) days from the first publication of this notice, or they will be forever barred.

THIS the 15th day of April, 1991. William Merle Smith, Executor of the Estate of John R. (Johnny) Smith

A-18-25-M-2-chg

Nicholas B. Phillips Lawyer **131 South Fulton Street** P.O. Box 566 luka, Mississippi 38852 (601)423-1989

Legal Notice

SUMMONS BY PUBLICATION IN THE CHANCERY COURT OF TISHOMINGO COUNTY,

**DEBORAH SANDERSON DURHAM** PLAINTIFF VS

DEFENDANT

SUMMONS

THE STATE OF MISSISSIPPI **TO: GREGORY SANDERSON** c/o O. C. Sanderson,

Route 2, Cherokee, Alabama You have been made a Defendant

in the suit filed in this Court by Deborah Sanderson Durham, Plaintiff, seeking Contempt of Court. Defendants other than you in this action are NONE.

You are required to mail or hand deliver a written response to the Complaint filed against you in this action to Tommy D. Cadle, Attorney for Plaintiff, whose address is P. O. Box 724, Booneville, MS 38829.

Your response must be mailed or delivered not later than thirty day after the 11th day of April, 1991, which is the date of the first publication of this summons. If your response is not so mailed or delivered, a judgment by default will be entered against you for the money or other relief demanded in the complaint.

You must also file the original of your Response with the Clerk of this Court within a reasonable time afterward.

Issued under my hand and the seal of said Court, this 3rd day of April, on Monday, May 6, 1991 at 10:00 A.M. at the office of the Clerk of the Board of Supervisors in the town of luka, Mississippi, received bids for the following:

One new Backhoe Loader with the following specifications: Engine: 2200 RPM 67SAE net HP or larger

Tires: Front-11L-16, 12pr F3 or larger Rear- 16.9-24, 8pr R4 or larger Operating Weight: 13,100 lb or larger Wobble stick controls transmission disconnect differential lock engaged on the go transmission sycronized 2nd 3rd 4th

transmission hydraulic reverser for on the go direction changes Backhoe: 24' backhoe bucket w/teeth

or larger Digging depth--13 ft. 3 in. or larger digging force--11,570 lb. or larger Loader: Break out force--9350 lb. or

larger Bucket--1 cubic yard heap capacity or

larger Additional Equipment: engine side shields, ROPS canopy,

This to be for the use and benefit of the Tishomingo County District Three.

The Board reserves the right to reject any and all bids.

This the 8th day of April, 1991. A-11-18-C

## **Legal Notice**

Legal Notice

IN THE CHANCERY COURT

OF TISHOMINGO COUNTY,

MISSISSIPPI

NOTICE TO CREDITORS

granted on the 4th day of April, 1991,

by the Chancery Court of Tishomingo

County, Mississippi to the under-

signed Co-Executrixes of the Estate

of Delmar T. Bullard, Deceased,

notice is hereby given to all persons

having claims against said estate to

present the same to the Clerk of this

Court for probate and registration ac-

cording to law, within ninety (90) days

from the first publication of this

THIS the 30th day of March, 1991.

Marie Dell Bullard Young

Co-Executrixes of the Estate of

Delmar T. Bullard, Deceased

Andrea Young Pruitt

notice, or they will be forever barred.

Nicholas B. Phillips

**131 South Fulton Street** 

luka, Mississippi 38852

Lawyer

P. O. Box 566

(601) 423-1989

A-11-18-25-chg

Letters Testamentary having been

NO. 11,691

ESTATE OF DELMAR T. BULLARD,

DECEASED

#### NOTICE OF PUBLIC HEARING

TO THE OWNERS OF THAT PORTION OF THE LAND HEREINAFTER DESCRIBED IN TISHOMINGO COUNTY, MISSISSIPPI:

You are hereby notified that the Board of Supervisors of Tishomingo County, Mississippi, will meet at 10:00 a.m., at the Board of Supervisor's Room in the Tishomingo County Courthouse on May 7, 1991, to resolve the question of the public convenience and necessity of the incorporation of the Sewer District Phase I, Inc. and whether it is economically sound and desirable to create said District, and all parties in interest are invited to appear before the Board at that time and express themselves in connection therewith

You are further notified that the proposed boundaries of the District are as follows:

All of that portion of Township 1 South, Range 11 East, Tishomingo County, Mississippi, being bounded on the east by the 423 foot contour of Pickwick Landing Lake, more particularly described as partial Section 30, partial Section 31, and partial Section 32 of said Township and Range.

Also, all of that portion of Township 1 South, Range 10 East, Tishomingo County, Mississippi, being bounded by the 423 foot contour of Yellow Creek Embayment to the west and north and the Tennessee River on the northeast, more particularly described as being all of partial Section 13, the southeast quarter of Section 14, the south 1/2 of the southwest 1/4 of Section 14, the southeast 1/4 of the southeast 1/4 of Section, 15, the northeast 1/4 of Section 22, the east 1/2 of the west 1/2 of the southeast 1/4 of Section 22, the east 1/2 of the southeast 1/4 of Section 22, all of Section 23, all of partial Section 24, the east 1/2 of the east 1/2 of Section 27, all of Section 26. all of Section 25, all of Section 35 less and except the west 1/4 of the north west 1/4 of said section, and all of Section 36 of said Township and Range. Also, that portion of Township 2 South, Range 10 East, Tishomingo County, Mississippi, more particularly described as follows:

All of Section 1, all of Section 2, the east 1/2 of Section 3 and bounded by the 423 foot contour of Pickwick Landing Lake on the north, the east 1/2 of the southwest 1/4 of Section 3 and bounded by the 423 foot contour of Pickwick Landing Lake, all of Section 10 which lies on the eastern shoreline of the Yellow Creek Embayment, all of Section 11, all of Section 12, all of that portion of the east 1/2 of Section 16 which lies north and east of the right-of-way of Mississippi State Highway No. 25, the northwest 1/4 of Section 15, the northeast 1/4 of Section 15, the north 1/2 of the southwest 1/4 of Section 15

Also, that portion of Township 2 South, Range 11 East, Tishomingo County, Mississippi, as follows

The west 1/2 of partial Section 5 as bounded by the 423 foot contour of Pickwick Landing Lake on the east, all of Section 6, all of Section 7 the west 1/2 of the northwest 1/4 of the northwest 1/4 of Section 8, the northern 1/2 of Section 18 as bounded by the 423 foot contour of Pickwick Landing Lake on

## Tishomingo County News - Vidette - Belmont News

Range 11 East, described as beginning at the Southwest Corner of said Range 11 East, described as beginning at the obstativest corner of said Quarter Section and run thence North 0 degrees 45 minutes East along a wire fence 1002 feet to the point of beginning hereof; thence run East 1000 wire fence 1002 feet to the point of a wire fence; thence North 89 degrees wire fence 1002 feet to the point of begin of the fence; thence North 89 degrees 25 feet; thence North 958 feet to a wire fence; thence corner; thence 25 feet; thence North 958 feet to a fence corner; thence 25 minutes West along a wire fence 778 feet to a fence corner; thence to minutes West along 5 degrees 35 minutes West 454 feet; thence to minutes West along a wire fence run minutes West 454 feet; thence North 79 South along a fence 5 degrees 35 minutes West 454 feet; thence North 79 South along a fence 5 degrees 35 the to a fence corner and an iron pin; then degrees 12 minutes West 178.3 feet to a fence corner and an iron pin; then degrees 12 minutes West 170.5 feet to the point of beginning ce South 0 degrees 45 minutes West 547 feet to the point of beginning Containing 20 acres, more or less.

PARCEL C: Part of the Southwest Quarter of Section 19, Township 3 South PARCEL C: Part of the Southwest corner of south Range 11 East, described as beginning at the Southwest Corner of said Range 11 East, described as beginning of degrees 45 minutes East along a Quarter Section and run thence North 0 degrees 45 minutes East along a Quarter Section and run thence work of beginning hereof; thence run North of wire fence 809.6 feet to the point of beginning hereof; thence run North of degrees 45 minutes East along a wire fence 192.4 feet; thence run East degrees 45 minutes East along a vire fence 192.4 feet; thence run East degrees 45 minutes East along a vire fence 192.4 feet; thence run East degrees 45 minutes East along a vire fence 192.4 feet; thence run East degrees 45 minutes East along a vire fence 192.4 feet; thence run East degrees 45 minutes East along a vire fence 192.4 feet; thence run East degrees 45 minutes East along a vire fence 192.4 feet; thence run East degrees 45 minutes East along a vire fence 192.4 feet; thence run East degrees 45 minutes East along a vire fence 192.4 feet; thence run East degrees 45 minutes East along a vire fence 192.4 feet; thence run East degrees 45 minutes East along a vire fence 192.4 feet; thence run East degrees 45 minutes East along a vire fence 192.4 feet; thence run East degrees 45 minutes East along a vire fence 192.4 feet; thence run East degrees 45 minutes East along a vire fence 192.4 feet; thence run East degrees 45 minutes East along a vire fence 192.4 feet; thence run East degrees 45 minutes East along a vire fence 192.4 feet; thence run East degrees 45 minutes East along a vire fence 192.4 feet; thence run East degrees 45 minutes East along a vire fence 192.4 feet; thence run East degrees 45 minutes East along a vire fence 192.4 feet; thence run East degrees 45 minutes East along a vire fence 192.4 feet; thence run East degrees 45 minutes East along a vire fence 192.4 feet; thence run East degrees 45 minutes East along a vire fence 192.4 feet; thence run East degrees 45 minutes East along a vire fence 192.4 feet; thence run East degrees 45 minutes East along a vire fence 192.4 feet; thence run East degrees 45 minutes East along a vire fence 192.4 feet; thence run East degrees 45 minutes East along a vire fence 192.4 feet; thence run East degrees 45 minutes East along a vire fence 192. degrees 45 minutes East along a where is the set of the run South 47 degrees 50 minutes west in a radius of 66.81 feet and an arc southwesterly direction with a curve having a radius of 66.81 feet and an arc southwesterly direction with a curve having a radius of 66.81 feet and an arc south west and arc south west an southwesterly direction with a curve number of the south beginning. Containing 1.33 acres, more or less.

PARCEL D: Part of the South west Quarter of Section 19, Township 3 PARCEL D: Part of the South version at the Northwest Corner of the Range 11 East, described as beginning at the Northwest Corner of the Range 11 East, described as beginning in a single fragment of the Southwest Quarter of Section 19, Township 3, Range 11 east, and run then Southwest Quarter of Section 19, Township of said Quarter Section 1323 feet to a steel stake for the true point of beginning; thence continue to run East on steel stake for the true point of Duarter Section 209 feet to a large steel stake for the true point of beginning, the section 209 feet to a large post oak the North boundary line of said Quarter Section 209 feet to a large post oak the North boundary line of said Quarter to a post oak tree; thence run New York and the section 200 feet to a large post oak the section 200 feet to a large post the North boundary line of said duting to a post oak tree; thence run North at tree; thence run North at the tree; thence run North at the tree run North tree; thence run South too leet take; thence run North 5 degrees East 150 degrees West 236 feet to a steel stake; thence run North 5 degrees East 150 degrees West 236 feet to a steer state, the state of the less. ALSO LESS AND EACEPT. described as beginning at the Southwest 19, Township 3, Range 11 East, described as beginning at the Southwest 19, Township 3, Range 11 East, described and a market of southwest Corner of the Northwest Quarter of Section 19, Township 3, Range 11 East corner of the Northwest dualer of boundary line of said Quarter Section and run thence East on the South boundary line of said Quarter Section and run thence East on the true point of beginning; thence run North a 1323 feet to a steel stake for the true point of public road, thence run North a degrees East 60 feet to the South side of a public road; thence run South 60 degrees East of feet to the South side of said public road 118 feet to the South 60 degrees East with the South side of said public road 118 feet to the South degrees East with the South state Section; thence run West on the South boundary line of said Quarter Section; thence run West on the South boundary line of said Quarter Section; thence run west on the South boundary line of said Quarter Section; thence run West on the South boundary line of said Quarter Section; thence run West on the South boundary line of said Quarter Section; thence run West on the South boundary line of said Quarter Section; thence run West on the South boundary line of said Quarter Section; thence run West on the South boundary line of said Quarter Section; thence run West on the South boundary line of said Quarter Section; thence run West on the South boundary line of said Quarter Section; thence run West on the South boundary line of said Quarter Section; the section; the section is the section of the South boundary line of said Quarter Section; the section; the section is the section of the section; the section of the section of the section of the section; the section of the section; the section of the section of the section of the section; the dary line of said Quarter Section 108 feet to the true point of beginning containing 1/8 acre, more or less.

TRACT 2: The property known as Lot No. 1, Block No. 1, fronting West on Coman Street and South on Dennis Street, and beginning at the Southwest Corner of said lot and running along the eastern line of Coman Street North 300 feet; thence East at right angles to Coman Street 200 feet; thence parallel with Coman Street running South 300 feet to Dennis Street; thence West along northern line of Dennis Street 200 feet to the point of beginning said lot being part of the Southwest Quarter of Section 19, Township Range 11 East, and known as the Dennis Place in the Town of luka Mississippi. ALSO: The property described as beginning at the Southwest Corner of Lot No. 1, Block No. 1, fronting West on Coman Street and South on Dennis Street and known as the Dennis Place, and running South 300 feet to Stone land and thence East at right angles 750 feet; thence Northat right angles about 600 feet; thence West at right angels about 550 feet to Northeast Corner of Dennis Place; thence South at right angles 300 feet to Southeast Corner of Dennis Place; thence West at right angles 200 feet in place of beginning. Said tract or parcel of land being part of Section 19 Township 3, Range 11 East and known as part of the Cacey Place in the Town of luka, Mississippi, and containing 7 acres, more or less, and being part of Southwest Quarter of Section 19, Township 3, Range 11 East, EX CEPTING OUT OF THE ABOVE DESCRIBED LANDS the several small lots formerly sold out of the said lands, which were not conveyed by Mrs. Cad dye Carmichael to James A. Sanders by deed dated April 29, 1977, which has been recorded in the Chancery Clerk's Office of Tishomingo County, Mississippi, at Deed Book B-88 at page 432.

TRACT 3: The Northeast Quarter of Block 38, D.R. Hubbard's Survey of the Town ot luka, Mississippi, described as follows:

Commencing at the Northeast Corner of said Block 38 and running 125 feet West; thence 125 feet South; thence 125 feet East to the street; thence Nor th with the street 125 feet to the point of beginning.

TRACT 4: Part of the Northeast Quarter of Section 30. Township 3, Range 11, (5A) purchased by James Sanders by Tax Deed dated 9/24/66 and being recorded in the Office of the Chancery Clerk of Tishomingo county, Mississippi, as shown by Deed Book B-53 at page 266.

TRACT 5: Part of Southwest Quarter of Section 19, Township 3, Range 11 beginning at the intersection of Indian Creek Road and Casey Springs Road and run South 125 feet to a stake; thence run northeasterly direction 230 feet to Indian Creek Road; thence run West with Indian Creek Road 225 feel to the point of beginning. This property joins the property already owned by James A. Sanders on the North side. EXCEPT  $\frac{1}{2}$  interest in and to a storm house located on this property, which was reserved by John H. Webb, Jr. in the deed of James A. Sanders, dated July 1, 1961, and recorded in the Chancery Clerk's Office of Tishomingo County, Mississippi, in Deed Book B-41 at page 400.

TRACT 6: Part of the Northwest Quarter of Section 30, Township 3, Range 11 East, more particularly described as follows: Beginning at the Northeast Corner of said Northwest Quarter, run thence West 46-1/3 rods to a stake thence South 43-2/3 rods to a stake; thence East 46-1/3 rods to a stake on quarter section line; thence North 43-2/3 rods to the point of beginning Containing 12 acres, more or less, EXCEPTING OUT OF THE ABOVE DESCRIBED LAND that part heretofore sold to Mack G. Rice by the Grantor described as follow: Part of the Northwest Quarter of section 30, Township 3, Range 11 East, described as beginning at the Northeast Corner of said Quarter, run thence West 46-1/3 rods; thence South parallel to the East line 43-2/3 rods, this point being the point of beginning; run thence East paralle to the North line 210 feet; thence North 210 feet; thence West 210 feet thence South 210 feet to the point of beginning. Containing 1 acre, and this excepted tract being the same tract set and recorded in Deed Book P-30, a page 132, of deed records of Tishomingo County, Mississippi, in the Office of the Chancery Clerk of said Tishomingo county, Mississippi

MISSISSIPPI

**GREGORY SANDERSON** 

**CAUSE NO. 9,643** 

2 Wheel Drive

At luka, Mississippi, be received by the City of luka at the City Hall until 7:00 p.m. May 7, 1991, and then at said office publicly opened and read aloud.

The City reserves the right to reject any or all bids. Respectfully David L. Nichols Mayor A-11-18-C

#### Legal Notice

IN THE CHANCERY COURT OF TISHOMINGO COUNTY, MISSISSIPPI IN THE MATTER OF THE ESTATE OF B.C. HALLMARK, DECEASED NO. 10,667 NOTICE OF HEARING

#### TO:

North Mississippi Medical Center U.S. Highway 45 South Tupelo, MS 38801

Tishomingo Hospital 1410 West Quitman luka, MS 38852

Mrs. Edith Dickinson Route 1 Golden, MS 38847 Teresa C. Pastorius 1743 E. Simsburry Street Palmdale, CA 93550

Wanda Hallmark 17700 South Western Ave. - #97 Gardena, CA 90248

Julian B. Hill, M.D. **806 Garfield Street** Tupelo, MS 38801

Internal Medicine Associates P.O. Box 7240 Tupelo, MS 38802

You are hereby noticed that a hearing will be held at 10:00 a.m. on the 26th day of April, 1991, at the Chancery Court Building in Corinth, MS, at which you may show cause, if any, why the above-styled and -numbered estate should not be declared insolvent, and said hearing will be for the further purpose of examining and adjudicating your claim before the Court, to allow or disallow said claim, and to apportion the assets of said estate between the allowed claims.

This the 1st day of April, 1991. Hayden Ables **Chancery Clerk** 

J. Barry Finch, Administrator P.O. Box 299, luka, MS 38852 (601) 423-6712 A-4-11-18-C

**HAYDEN ABLES Chancery Court Clerk Geray Pickle Deputy Clerk** of Tishomingo County A-11-18-25-M-2-C

**Public Notice** 

**PUBLIC NOTICE** 

Pursuant to the order of the Mayor and Board of Aldermen, notice is hereby given to all persons interested In or in any way affected thereby that Oliver Benjamin has filed an application with the undresigned to have rezoned the following described property from zone R-1 to zone R-3.

Legal Description Of Property Property in Section 13, Township 3, Range 10 Inside the City of luke Joining Jerry McCullogh on the North, Charles Kay on the West and Ruby Letchworth on the south.

Said application will be heard by the Mayor and Board of Aldermen, at City Hall, 7:00 p.m., May 7, 1991, at which time all parties interested in or affected thereby will be heard. Any objection thereto may be made by any person and if made in writing must be filed with the undersigned before said time of hearing. This the 2nd day of April, 1991.

> **David Nichols, Mayor** A-11-18-C

#### Legal Notice

PUBLIC NOTICE Pursuant to the order of the Mayor and Board of Aldermen, notice is hereby given to all persons interested in or in any way affected thereby that Ron Terry has filed an application with the undersigned to have rezoned the following described property from zone A-1 to zone R-3.

Legal Description Of Property 7.5 acres in Section 24, Township 3, Range 10 on Pleasant Hill road.

Said application will be heard by the Mayor and Board of Aldermen, at City Hall, 7:00 p.m., May 7, 1991, at which time all parties interested in or affected thereby will be heard. Any objection thereto may be made by any person and if made in writing must be filed with the undersigned before said time of hearing.

This the 2nd day of April, 1991. David L. Nichols, Mayor A-11-18-C

## Legal Notice

The Board of Supervisors of Tishomingo County, Mississippi, will the east.

This the 15th day of April, 1991.

D.W. McKee, President Tishomingo County Board of Supervisors

Given under my hand and official seal of office this the 15th day of April, 1991

> Hayden Ables, Clerk **Tishomingo County Board of Supervisors** A-18-25-M-2-chg

#### Legal Notice

#### NOTICE OF SALE

Pursuant to the provisions of a Decree entered by the Chancery Court of Tishomingo County, Mississippi, on the 4th day of April, 1991, in Cause No. 11,299, styled "Billie Jean Hicks Et Al, Plaintiffs, vs. James Lloyd Sanders Et Al, Defendants", I, Hayden Ables, Chancery Court Clerk of Tishomingo County, Mississippi, as Special Commissioner, will offer for sale and will sell subject to confirmation as hereinafter specified to the highest and best bidder for cash between 11:00 o'clock A.M. and 4:00 o'clock P.M. on the 6th day of May, 1991, at the East Front doors of the Tishomingo County Courthouse in the City of luka, Tishomingo County, Mississippi, the following described property:

Situated in the County of Tishomingo, State of Mississippi, to-wit:

TRACT 1: Part of the Southwest Quarter of Section 19, Township 3, Range 11 East, and more particularly described as beginning at a point 36 rods East of the Northwest Corner of the said Southwest 1/4 and running South 34 rods; thence West 36 rods; thence South 106 rods and 12 feet; thence East 160 rods; thence North 28 rods; thence West 34 rods and 14 feet; thence South 7 rods and 7 feet; thence West 34 rods and 14 feet; thence North 95 ft; thence West 57 rods and 5 feet to the point of beginning. Containing 84 acres, more or less.

#### LESS AND EXCEPT the following parcels of land:

PARCEL A:Part of the Southwest Quarter of Section 19, Township 3 South. Range 11 East, described as beginning at the Southwest Corner of said Quarter Section and run thence North 0 degrees 45 minutes East along a wire fence 1549 feet to an iron pin and a fence corner; thence South 79 degrees 12 minutes East 178.3 feet along a fence; thence North 5 degrees 35 minutes East 454 feet to a gum tree; thence South 89 degrees 25 minutes East 917 feet along a fence; thence North 85 degrees 01 minute East 162 feet; thence North 89 degrees 49 minutes East 128.1 feet; thence South 7 degrees 11 minutes West 148.8 feet to an iron pin; thence South 85 degrees 26 minutes East 207.6 feet to a fence corner; thence South 20 degrees 25 minutes East 120 feet; thence South 3 degrees 50 minutes West 304 feet along a wire fence; thence South 1 degree 05 minutes East 394 feet along a wire fence; thence South 2 degrees 29 minutes West 132 feet along said fence; thence South 0 degrees 40 minutes West 510 feet along a fence; thence South 51 degrees 50 minutes West 412 feet along a wire fence; thence South 66 degrees 10 minutes West 205 feet; thence North 88 degrees 25 minutes West 205 feet: thence South 88 degrees 00 minutes West 700 feet; thence South 89 degrees 11 minutes West 237 feet to the point of beginning, containing 69.20 acres, LESS AND EXCEPT the two acres of land reserved by James A. Sanders and wife, Addie Lee Sanders in the deed to Bobby F. King, M.D. and Kelly S. Segars, M.D., dated May 1977, which has been recorded in the Chancery Clerk's Office of Tishomingo County, Mississippi, in Deed Book B-88 at pages 477-478, which two acres is referred to in said deed as the two acres upon which James A. Sanders and Addie Lee Sanders maintained their home and in which deed James A. Sanders and Addie Lee Sanders reserved the right and privilege to select the boundaries of said two acres upon a survey of the same.

PARCEL B: Part of the Southwest Quarter of Section 19, Township 3 South,

TRACT 7: Part of the Southwest Quarter of Section 19, Township 3, Range 11 East in the Town of luka, Tishomingo County, Mississippi, described as follows:

Beginning at the Southeast corner of Block 44 of Terry's Survey of the Town of luka, now owned by Jewel Drake; run South 50 feet along the West line of Jim Moody property; thence West 70 feet; thence North 50 feet parallel to first line; thence East 70 feet to the point of beginning.

TRACT 8: Part of the Southwest Quarter of Section 19, Township 3, Range 1 East, described as follow: Begin at the Southeast Corner of the South Quarter, thence run North on the east boundary of the Southwest Quarter 28 rods

thence run North parallel to the South boundary 34 rods to the true point of beginning; thence West 210 feet to steel stake; thence run South 152 feel to the North boundary of James Sanders' tract of land; thence run East with the North line of James Sanders 210 feet to steel stake; thence run North 132 feet to the point of beginning, and being the same property by Herbel M. Biggs to James A. Sanders by deed dated April 1, 1980, which has been recorded in the Chancery Clerk's Office of Tishomingo County, Mississipple in Deed Book B-99 at page 750.

TRACT 9: Two (2) acres, more or less, in the Southwest Quarter of Section 19, Township 3, Range 11, described in the deed from Robert D. Sims I James Sanders, dated September 25, 1961, which has been recorded in the Chancery Clerk's Office of Tishomingo County, Mississippi, in Deed Book B-42 at page 3.

TRACT-10: Eight (8) acres, more or less, in the Southwest Quarter of Section 19, Township 2, and the complete tion 19, Township 3, Range 11, described in the deed from Robert D. Sims I James Sanders, dated September 25, 1961, which has been recorded in the Chancery Clerk's Office of The Book Chancery Clerk's Office of Tishomingo County, Mississippi, in Deed Book B-42 at page 4 B-42 at page 4.

The said property shall be first offered for sale as ten (10) separate tracts shown in the description as shown in the description and then offered for sale as an entirety; and the price bid for the entirety is in excess of the amounts bid for the track separately, the property shall be sold as an entirety, otherwise it shall be sold by the separate tracts, and it shall be declared sold to the highest and best bidder or bidders as the best bidder or bidders, as the case may be, for cash, subject only to the confirmation of the sale by the Court.

The successful bidder(s) shall be required to pay to the undersigned a special commissioner at the conclusion of the public sale, a sum equal 10 percent of the high bid 10 percent of the high bid made by said bidder with the balance of the public sale, a sum of the chase price to be paid in full after the sale has been confirmed as herein ter specified and when the special commissioners tenders a deed conveying the property to the veying the property to the successful bidder(s), which deposit shall be returned to the said bidder(s) if the sale is not confirmed.

The sale of the above described property will be subject to confirmation or confirmation of the chancery court of Tick by the Chancery Court of Tishomingo County, Mississippi, at 10:00 0'clock A.M. on the 17th day of May 10:00 are thoused A.M. on the 17th day of May, 1991, at the Tishomingo County courthouse the City of Juka Mission (1991), at the Tishomingo County courthouse the City of luka, Mississippi.

The title to the above described property is believed to be good but the advertige as he will be able to be good but the as he undersigned special commissioner will sell and convey only such title as h possesses as special commissioner will sell and convey only such title possesses as special commissioner. WITNESS my signature on this 5th day of April, 1991.

Hayden Able Chancery Court Clerk As Special Commissioner A-11-18-25-M-2-C



Rurnsville Observes Library Week--The town of Bursyille joins with the Burnsville School System in showing support for National Library Week at the Burnsville Public library. Pictured is Mayor Bobby H. Johnson and High school Principal Charles Skinner.

#### Legal Notice SUMMONS BY PUBLICATION IN THE CHANCERY COURT OF TISHOMINGO COUNTY MISSISSIPPI Howard L. Ragan Plantiff(s) **Civil Action, File No. 11709**

VS. Defendant(s)

Sandra L. Ragan

SUMMONS THE STATE OF MISSISSIPPI 0: SANDRA L. RAGAN 239 N. Rutland Street Watertown, New York 13601

You have been made a Defendant in he suite filed in this Court by Howard Ragan, Plaintiff(s), seeking a divor-

You are required to mail or hand deliver a written response to the complaint filed against you in this action to Honorable John A. Ferrell, Attorney for Plaintiff(s), whose address is P.O. Box 146, Booneville, MS 38829

Your response must be mailed or delivered not later than thirty days after the 18th day of April, 1991, which is the date of the first publication of this summons. If your response is not so mailed or delivered, a judgment by default will be entered against you for the money or other relief demanded in the complaint.

You must also file the original of your Response with the Clerk of this Court within a reasonable time afterward.

issued under my hand and the seal of said Court, this 15th day of April, 1991.

**Hayden Ables Clerk of Tishomingo County** 1008 Hwy 25 S. luka, MS. 38852 **Geray Pickle Deputy Clerk** A-18-25-M-2-9-C

## Legal Notice

TRUSTEE'S NOTICE OF SALE STATE OF MISSISSIPPI COUNTY OF TISHOMINGO

WHEREAS, on 14th day of April, 1990, Leonard D. Bugg and wife, Kathy M. Bugg, executed a Deed of Trust to J. Barry Finch, Trustee for the benefit of First American National Bank, which said Deed of Trust is now on record in the Office of the Chancery Clerk of Tishomingo County, Mississippi, at luka, Mississippi, in Book 150, page 369, of the records of Deeds of Trust of said County; and WHEREAS, default having been made in the payment of the indebtedness secured by said Deed of Trust and the holder of the Note and Deed of Trust having requested the undersigned Trustee so to do, I will, on the 10th day of May, 1991, offer for sale at public outcry and sell during legal hours, being between the hours of 11:00 a.m. and 4:00 p.m., at the east front door of the Tishomingo County Courthouse in luka. Tishomingo County, Mississippi, for cash to the highest and best bidder, the following described property situated in Tishomingo County, Mississippi, more particularly described as follows, to-wit:-

Part of the NE<sup>1</sup>⁄<sub>4</sub> of Section 24, Town-ship 2 South, Range 10 East, described as beginning at the northwest corner of said quarter section and run thence N. 87° 20' W. 1228.2 feet to the center of a gravel road and to the point of beginning hereof; thence run east 1575 feet to the nor-theast corner of said quarter section; thence run south with the east boundary of said quarter section 700 feet; thence run N. 87° 35' W. 1635 feet to the center of said gravel road; thence run in a northerly direction with the meanderings of said gravel road 700 feet, more or less, to the point of beginning, containing 30 acres, more or less.

**TROUBLED WITH BILLS? We can** help! Debt consolidation for all major credit cards, personal loans up to \$20,000. 1-800-333-0089. A-18-25-M-2-9-chg

Legal Notice FORM 1C · SUMMONS

**BY PUBLICATION** IN THE CHANCERY COURT OF TISHOMINGO COUNTY, MISSISSIPPI **DORIS ELAINE LONG CALHOUN** 

PLAINTIFF **CIVIL ACTION, FILE NO. 11,570** 

CHARLOTTE ANNE GONCE DEFENDANT SUMMONS THE STATE OF MISSISSIPPI **TO: Charlotte Anne Gonce** Route 1, Box 811 Anderson, Texas 77830

You have been made a Defendant in the suit filed in this Court by Doris Elaine Long Calhoun, Plaintiff, seeking to close the Estate of J.C. Long, deceased, and discharge of Executrix.

You are required to mail or hand deliver a written response to the Complaint filed againt you in this action to Harold S. Jackson, Attorney for Plaintiff, whose address is P.O. Box 414, luka, Mississippi 38852.

YOUR RESPONSE MUST BE MAILED OR DELIVERED NOT LATER THAN THIRTY DAYS AFTER THE **18TH DAY OF APRIL, 1991, WHICH IS** THE DATE OF THE FIRST PUBLICATION OF THIS SUMMONS. IF YOUR RESPONSE IS NOT SO MAILED OR DELIVERED. JUDGMENT BY DEFAULT WILL BE ENTERED AGAINST YOU FOR THE MONEY OR OTHER RELIEF DEMANDED IN THE COMPLAINT.

You must also file the original of your Response with the Clerk of this Court within a reasonable time after-

ward. Issued under my hand and the seal of said Court, this 16th day of April, 1991.

> **Hayden Ables Chancery Clerk of** Tishomingo County, Mississippi 1008 Hwy. 25 South luka, Mississippi 38852

> > A-18-25-M-2-chg

## Legal Notice

IN THE CHANCERY COURT OF TISHOMINGO COUNTY, MISSISSIPPI SANDRA DAVIS SHELBY PLAINTIFF VS. CIVIL ACTION, FILE NO. 11697 DEFENDANT **BRIAN SHELBY** 

SUMMONS THE STATE OF MISSISSIPPI **TO: Brian Shelby** ADDRESS UNKNOWN

You have been made a Defendant in the suit filed in this Court by Sandra Davis Shelby, Plaintiff, seeking a divorce.

You are required to mail or hand deliver a written response to the Complaint filed against you in this action to J. Barry Finch, Attorney for Plaintiff, whose address is P.O. Box 299, luka, MS 38852.

YOUR RESPONSE MUST BE MAILED OR DELIVERED NOT LATER THAN THIRTY DAYS AFTER THE 18TH DAY OF APRIL, 1991, WHICH IS THE DATE OF THE FIRST PUBLICATION OF THIS SUMMONS. IF YOUR RESPONSE IS NOT SO MAILED OR DELIVERED, JUDGMENT BY DEFAULT WILL BE ENTERED AGAINST YOU FOR THE MONEY OR OTHER RELIEF DEMANDED IN THE COMPLAINT.

You must also file the original of your Response with the Clerk of this Court within a reasonable time after-

ward

Issued under my hand and the seal of said Court, this 11th day of April, 1991.

Hayden Ables Chancery Clerk of Tishomingo County, Mississippi 1008 Hwy. 25 South (Seal) A-18-25-M-2-chg

## **Route 2 News**


Visiting with the Jimmy Daniels

family over the weekend were Rexcien Hays and Chip Stockton of Hoschton, Georgia. Carl Blackard of Blytheville, Ark. and Carla Ferguson of Memphis spent a few days recently with Ms. Jessie Grisham.

Thursday, April 18, 1991 Page 17

Mrs. Kathy Davis of Memphis spent the weekend with her parents Hershel and Joyce Robertson.

Mr. and Mrs. Harold Davis and Mr. and Mrs. Byrom Davis of Southaven visited with Delma Dean on Sunday and attended services at Harmony Church



Air - Auto - Steering - Good Miles - 1 Owner

PUBLICATION COPY - COMMERCIAL AND SAVINGS BANKS CONSOLIDATED REPORT OF CONDITION (Including Domestic and Foreign Subsidiaries)

STATE 035	720	01
DIALE 000	1.00	31

		STATE BANK NO.	The second second second
			85-422
and the second s		FEDERAL RESERVE DIS	0
Iuka Guaranty Bank	ZIP CODE	CLOSE OF BUSINE	SS DATE
COUNT		852 March 29,	
Iuka Tishomingo Miss		ounts in Thousands Bil	Mil Thou
SSETS			
. Cash and balances due from depository institutions: a. Noninterest – b	earing balances and currenc	y and coin	2 874 1.a.
b. Interest - bear	ng balances		0 1.b.
2. Securities	1.000 (0.000)		62 876 2.
<ol> <li>Federal funds sold &amp; securities purchased under agreements to resell in</li> </ol>		K	12 050 00
& of its Edge & Agreement subsidiaries, & in IBEs: a. Federal funds	sold		12 950 3.a. 0 3.b.
b. Securities purc	hased under agreements to	Tesell VIII	SUITS ITTA
Loans and lease financing receivables: a. Loans and leases, net of unearned income	t ou +r rollet demanded	23 195	4.a.
			4.b.
c. LESS: Allocated transfer risk reserve			4.c.
d. Loans and leases, net of unearned income, allowance, and reserve	(item 4.a minus 4.b and 4.c)		22 797 4.d.
Assets held in trading accounts			0 5.
Premises and fixed assets (including capitalized leases)			533 6. 508 7.
Other real estate owned	••••••		0 8.
8. Investments in unconsolidated subsidiaries and associated companies			0 9.
<ul> <li>Customers' liability to this bank on acceptances outstanding</li> <li>Intangible assets:</li> </ul>		A REAL AND	1 134 10.
). Intangible assets -		and the second second second	1 896 11.
2. a. Total assets (sum of items 1 through 11)			105 568 12.a.
b Loans deferred pursuant to 12 U.S.C. 1823 (j)			0 12.b.
c. Total assets and losses deferred pursuant to 12 U.S.C. 1823(j) (sum	of items 12.a and 12.b)		105 568 12.c.
ABILITIES			95 181 13.a.
3. Deposits: a. In domestic offices		8 772	13.a.(
<ul><li>(1) Noninterest – bearing</li><li>(2) Interest – bearing</li></ul>	8-9-9-99-9-9-9-9-9-9-9-9-9-9-9-9-9-9-9-		13.a.(
<ul> <li>b. In foreign offices, Edge and Agreement subsidiaries, and</li> </ul>	IBFs	become the second	0 13.b.
(1) Noninterest – bearing		0	13.b.(
(2) Interest – bearing		0	13.b.(
<ol> <li>Federal funds purchased and securities sold under agreements to repute</li> </ol>	urchase in domestic offices o	f the bank	SIII AIIIA
& of its Edge & Agreement subsidiaries, & in IBFs: a. Federal funds	purchased	and the state of t	0 14.a. 0 14.b.
b. Securities sole	d under agreements to repure	chase	0 14.b. 0 15.
5. Demand notes issued to the U.S. Treasury			0 16.
6 Other borrowed money			0 17.
7 Mortgage indebtedness and obligations under capitalized leases			0 18.
8. Bank's liability on acceptances executed and outstanding			0 19.
9. Subordinated notes and debentures			922 20.
20. Other liabilities 21. Total liabilites (sum of items 13 through 20)			96 103 21.
2. Limited – life preferred stock and related surplus			0 22.
OUITY CAPITAL			0 23.
3 Perpetual preferred stock and related surplus (No. of shares outstand	ng 0		NUTRITIA
A Common stock (No. of shares a. Authorized	1,500		150 24.
b. Outstanding	1.1.1.1.1.1.1.1.1.1.1.1.1.1.1.1.1.1.1.		8 500 25.
25. Surplus (exclude all surplus related to preferred stock)			1 076 26.a.
a used and another and capital reserves		Can Andread and the Constant of Constant of Constant	261 26.b.
<ul> <li>b. LESS: Net unrealized loss on marketable equity securities</li> <li>c. Cumulative foreign currency translation adjustments</li> </ul>			1X////X////A
			9 465 28.a.
27. Cumulative foreign currency translation adjustments		And the second se	
28. a. Total equity capital (sum of items 23 through 27)		A REAL PROPERTY AND A REAL	0 1.65 28.0
<ul> <li>28. a. Total equity capital (sum of items 23 through 27)</li> <li>b. Losses deferred pursuant to 12 U.S.C. 1823 (j)</li> <li>c. Total equity capital and losses deferred pursuant to 12 U.S.C. 182</li> </ul>	3 (j) (sum of items 28.a. & 2	A REAL PROPERTY AND A REAL	9 465 28.c.
<ul> <li>28. a. Total equity capital (sum of items 23 through 27)</li> <li>b. Losses deferred pursuant to 12 U.S.C. 1823 (j)</li> <li>c. Total equity capital and losses deferred pursuant to 12 U.S.C. 182</li> </ul>	3 (j) (sum of items 28.a. & 2 deferred pursuant to	8.b)	9 465 28.c.
<ul> <li>28. a. Total equity capital (sum of items 23 through 27)</li> <li>b. Losses deferred pursuant to 12 U.S.C. 1823 (j)</li> <li>c. Total equity capital and losses deferred pursuant to 12 U.S.C. 182</li> <li>29. Total liabilities, limited – life preferred stock, equity capital, and losses 12 U.S.C. 1823 (j) (sum of items 21, 22, and 28.c)</li> </ul>	3 (j) (sum of items 28.a. & 2 deferred pursuant to	8.b)	0 1.65 28.0
<ul> <li>28. a. Total equity capital (sum of items 23 through 27)</li> <li>b. Losses deferred pursuant to 12 U.S.C. 1823 (j)</li> <li>c. Total equity capital and losses deferred pursuant to 12 U.S.C. 182</li> <li>29. Total liabilities, limited – life preferred stock, equity capital, and losses 12 U.S.C. 1823 (j) (sum of items 21, 22, and 28.c)</li> <li>MEMORANDA: Amounts outstanding as of Report of Condition dat</li> </ul>	3 (j) (sum of items 28.a. & 2 deferred pursuant to	8.b)	9 465 28.C 9 465 28.C 105 568 29.
<ul> <li>28. a. Total equity capital (sum of items 23 through 27)</li> <li>b. Losses deferred pursuant to 12 U.S.C. 1823 (j)</li> <li>c. Total equity capital and losses deferred pursuant to 12 U.S.C. 182</li> <li>29. Total liabilities, limited – life preferred stock, equity capital, and losses 12 U.S.C. 1823 (j) (sum of items 21, 22, and 28.c)</li> <li>MEMORANDA: Amounts outstanding as of Report of Condition dat</li> <li>I. a. Standby letters of credit. Total</li> </ul>	3 (j) (sum of items 28.a. & 2 deferred pursuant to e: through participations	8.b)	9 465 28.0 28.0 28.0 28.0 28.0 28.0 28.0 28.0
<ul> <li>28. a. Total equity capital (sum of items 23 through 27)</li> <li>b. Losses deferred pursuant to 12 U.S.C. 1823 (j)</li> <li>c. Total equity capital and losses deferred pursuant to 12 U.S.C. 182</li> <li>29. Total liabilities, limited – life preferred stock, equity capital, and losses 12 U.S.C. 1823 (j) (sum of items 21, 22, and 28.c)</li> <li>MEMORANDA: Amounts outstanding as of Report of Condition dat</li> <li>1. a. Standby letters of credit. Total</li> <li>1. b.Amount of Standby letters of credit in memo 1.a. conveyed to others</li> </ul>	3 (j) (sum of items 28.a. & 2 deferred pursuant to e: through participations	8.b)	9 465 28.0 28.0 105 568 29. MEN 133 1.a. 0 1.b. (s) signing the report.
<ul> <li>8. a. Total equity capital (sum of items 23 through 27)</li> <li>b. Losses deferred pursuant to 12 U.S.C. 1823 (j)</li> <li>c. Total equity capital and losses deferred pursuant to 12 U.S.C. 182</li> <li>19. Total liabilities, limited – life preferred stock, equity capital, and losses 12 U.S.C. 1823 (j) (sum of items 21, 22, and 28.c)</li> <li>MEMORANDA: Amounts outstanding as of Report of Condition dat</li> <li>a. Standby letters of credit. Total</li> <li>b.Amount of Standby letters of credit in memo 1.a. conveyed to others</li> <li>NOTE: This report must be signed by an authorized officer(s) and atteste</li> </ul>	3 (j) (sum of items 28.a. & 2 deferred pursuant to e: through participations	8.b)	9 465 28.0 28.0 105 568 29. MEN 133 1.a. 0 1.b. (s) signing the report.
<ul> <li>8. a. Total equity capital (sum of items 23 through 27)</li> <li>b. Losses deferred pursuant to 12 U.S.C. 1823 (j)</li> <li>c. Total equity capital and losses deferred pursuant to 12 U.S.C. 182</li> <li>19. Total liabilities, limited – life preferred stock, equity capital, and losses 12 U.S.C. 1823 (j) (sum of items 21, 22, and 28.c)</li> <li>MEMORANDA: Amounts outstanding as of Report of Condition dat</li> <li>a. Standby letters of credit. Total</li> <li>b.Amount of Standby letters of credit in memo 1.a. conveyed to others</li> <li>NOTE: This report must be signed by an authorized officer(s) and atteste</li> <li>IWe, the undersigned officer(s), do hereby declare that this Report of Condition dat</li> </ul>	3 (j) (sum of items 28.a. & 2 deferred pursuant to e: through participations	8.b)	9 465 28.0 28.0 28.0 28.0 28.0 28.0 28.0 28.0
<ul> <li>8. a. Total equity capital (sum of items 23 through 27)</li> <li>b. Losses deferred pursuant to 12 U.S.C. 1823 (j)</li> <li>c. Total equity capital and losses deferred pursuant to 12 U.S.C. 182</li> <li>29. Total liabilities, limited – life preferred stock, equity capital, and losses 12 U.S.C. 1823 (j) (sum of items 21, 22, and 28.c)</li> <li>MEMORANDA: Amounts outstanding as of Report of Condition dat</li> <li>i. a. Standby letters of credit. Total</li> <li>i. b.Amount of Standby letters of credit in memo 1.a. conveyed to others</li> <li>NOTE: This report must be signed by an authorized officer(s) and atteste</li> <li>I/We, the undersigned officer(s), do hereby declare that this Report of Condition dat</li> <li>a. Correct to the best of my (our) knowledge and belief.</li> </ul>	3 (j) (sum of items 28.a. & 2 deferred pursuant to e: through participations	8.b)	9 465 28.c. 28.c. 28.c. 28.c. 28.c. 28.c. 28.c. 28.c. 28.c. 28.c. 28.c. 29. MEN 1.33 1.a. 1.b. (s) signing the report. instructions and is tr
<ul> <li>18. a. Total equity capital (sum of items 23 through 27)</li> <li>b. Losses deferred pursuant to 12 U.S.C. 1823 (j)</li> <li>c. Total equity capital and losses deferred pursuant to 12 U.S.C. 182</li> <li>29. Total liabilities, limited – life preferred stock, equity capital, and losses 12 U.S.C. 1823 (j) (sum of items 21, 22, and 28.c)</li> <li>MEMORANDA: Amounts outstanding as of Report of Condition dat</li> <li>a. Standby letters of credit. Total</li> <li>b. b.Amount of Standby letters of credit in memo 1.a. conveyed to others</li> <li>NOTE: This report must be signed by an authorized officer(s) and atteste</li> <li>I.We, the undersigned officer(s), do hereby declare that this Report of Condition dat</li> <li>a. SIGNATURE OF OFFICER(S) AUTHORIZED TO SIGN REPORT</li> <li>M. C. AMULLAN, AND TILLE OF OFFICER(S) AUTHORIZED TO SIGN REPORT</li> </ul>	3 (j) (sum of items 28.a. & 2 deferred pursuant to e: through participations	8.b)	9 465 28.c. 28.c. 28.c. 28.c. 28.c. 28.c. 28.c. 28.c. 28.c. 28.c. 28.c. 29. MEN 1.33 1.a. 1.b. (s) signing the report. instructions and is tr
<ul> <li>28. a. Total equity capital (sum of items 23 through 27)</li> <li>b. Losses deferred pursuant to 12 U.S.C. 1823 (j)</li> <li>c. Total equity capital and losses deferred pursuant to 12 U.S.C. 182</li> <li>29. Total liabilities, limited – life preferred stock, equity capital, and losses 12 U.S.C. 1823 (j) (sum of items 21, 22, and 28.c)</li> <li>MEMORANDA: Amounts outstanding as of Report of Condition dat</li> <li>1. a. Standby letters of credit. Total</li> <li>1. b.Amount of Standby letters of credit in memo 1.a. conveyed to others</li> <li>NOTE: This report must be signed by an authorized officer(s) and atteste</li> <li>I/We, the undersigned officer(s), do hereby declare that this Report of Conad correct to the best of my (our) knowledge and belief.</li> <li>SIGNATURE OF OFFICER(S) AUTHORIZED TO SIGN REPORT</li> <li>MAME AND TITLE OF OFFICER(S) AUTHORIZED TO SIGN REPORT</li> </ul>	3 (j) (sum of items 28.a. & 2 deferred pursuant to e: through participations d by not less than three direc ndition has been prepared in	8.b)	28.0 28.0 28.0 28.0 28.0 28.0 28.0 28.0
<ul> <li>28. a. Total equity capital (sum of items 23 through 27)</li> <li>b. Losses deferred pursuant to 12 U.S.C. 1823 (j)</li> <li>c. Total equity capital and losses deferred pursuant to 12 U.S.C. 182</li> <li>29. Total liabilities, limited – life preferred stock, equity capital, and losses 12 U.S.C. 1823 (j) (sum of items 21, 22, and 28.c)</li> <li>MEMORANDA: Amounts outstanding as of Report of Condition dat 1. a. Standby letters of credit. Total</li> <li>1. b.Amount of Standby letters of credit in memo 1.a. conveyed to others</li> <li>NOTE: This report must be signed by an authorized officer(s) and atteste I/We, the undersigned officer(s), do hereby declare that this Report of Con and correct to the best of my (our) knowledge and belief.</li> <li>SIGNATURE OF OFFICER(S) AUTHORIZED TO SIGN REPORT</li> <li>MAME AND TITLE OF OFFICER(S) AUTHORIZED TO SIGN REPORT</li> <li>Jeanette M. Easterling, Cashier</li> </ul>	3 (j) (sum of items 28.a. & 2 deferred pursuant to e: through participations d by not less than three direc ndition has been prepared in	8.b)	9         465         28.0           105         568         29.           105         568         29.           MEN         1.33         1.a.           0         1.b.         1.b.           (s) signing the report.         instructions and is the second
<ul> <li>28. a. Total equity capital (sum of items 23 through 27)</li> <li>b. Losses deferred pursuant to 12 U.S.C. 1823 (j)</li> <li>c. Total equity capital and losses deferred pursuant to 12 U.S.C. 182</li> <li>29. Total liabilities, limited – life preferred stock, equity capital, and losses 12 U.S.C. 1823 (j) (sum of items 21, 22, and 28.c)</li> <li>MEMORANDA: Amounts outstanding as of Report of Condition dat 1. a. Standby letters of credit. Total</li> <li>1. b.Amount of Standby letters of credit in memo 1.a. conveyed to others</li> <li>NOTE: This report must be signed by an authorized officer(s) and atteste</li> <li>I/We, the undersigned officer(s), do hereby declare that this Report of Cona correct to the best of my (our) knowledge and belief.</li> <li>SIGNATURE OF OFFICER(S) AUTHORIZED TO SIGN REPORT</li> <li>Jeanette M. Easterling, Cashier</li> <li>We, the undersigned directors, attest the correctness of this Report of Cona knowledge and belief and has been prepared in conformance with officiant of the officiant of the set of the correct of the cor</li></ul>	3 (j) (sum of items 28.a. & 2 deferred pursuant to e: through participations d by not less than three direc ndition has been prepared in bindition and declare that it has i instructions and is true and DIRECTOR	8.b)	9 465 28.0 28.0 28.0 28.0 28.0 28.0 28.0 28.0 28.0 28.0 28.0 28.0 28.0 105 568 29. MEN 1.a. 1.b. (s) signing the report. instructions and is the April 12, 199 ONE NO. -3672 nd to the best of our DRECIOR
<ul> <li>28. a. Total equity capital (sum of items 23 through 27)</li> <li>b. Losses deferred pursuant to 12 U.S.C. 1823 (j)</li> <li>c. Total equity capital and losses deferred pursuant to 12 U.S.C. 182</li> <li>29. Total liabilities, limited – life preferred stock, equity capital, and losses 12 U.S.C. 1823 (j) (sum of items 21, 22, and 28.c)</li> <li>MEMORANDA: Amounts outstanding as of Report of Condition dat 1. a. Standby letters of credit. Total</li> <li>1. b.Amount of Standby letters of credit in memo 1.a. conveyed to others</li> <li>NOTE: This report must be signed by an authorized officer(s) and atteste</li> <li>I/We, the undersigned officer(s), do hereby declare that this Report of Cona correct to the best of my (our) knowledge and belief.</li> <li>SIGNATURE OF OFFICER(S) AUTHORIZED TO SIGN REPORT</li> <li>J. M.M.L.L. M. Easterling, Cashier</li> <li>We, the undersigned directors, attest the correctness of this Report of Cona knowledge and belief and has been prepared in conformance with official standby for the set of the correct correct is and has been prepared in conformance with official standby for the set of the correct correct is and has been prepared in conformance with official standby for the set of the correct correct is and has been prepared in conformance with official standby for the set of the correct correct is and has been prepared in conformance with official standby for the set of the correct correct is and belief and has been prepared in conformance with official standby for the set of the correct point of the set of the set of the correct correct is and belief and has been prepared in conformance with official standby for the set of the correct point of the set of the correct point of the correct point of the correct point of the correct point of the set of the correct point o</li></ul>	3 (j) (sum of items 28.a. & 2 deferred pursuant to e: through participations d by not less than three direc ndition has been prepared in dition has been prepared in bondition and declare that it has i instructions and is true and	8.b)	9         465         28.0           105         568         29.           105         568         29.           MEN         1.33         1.a.           0         1.b.         1.b.           (s) signing the report.         instructions and is the second
<ul> <li>28. a. Total equity capital (sum of items 23 through 27)</li> <li>b. Losses deferred pursuant to 12 U.S.C. 1823 (j)</li> <li>c. Total equity capital and losses deferred pursuant to 12 U.S.C. 182</li> <li>29. Total liabilities, limited – life preferred stock, equity capital, and losses 12 U.S.C. 1823 (j) (sum of items 21, 22, and 28.c)</li> <li>MEMORANDA: Amounts outstanding as of Report of Condition dat 1. a. Standby letters of credit. Total</li> <li>1. b. Amount of Standby letters of credit in memo 1.a. conveyed to others</li> <li>NOTE: This report must be signed by an authorized officer(s) and atteste</li> <li>I/We, the undersigned officer(s), do hereby declare that this Report of Conand correct to the best of my (our) knowledge and belief.</li> <li>SIGNATURE OF OFFICER(S) AUTHORIZED TO SIGN REPORT</li> <li>Jeanette M. Easterling, Cashier</li> <li>We, the undersigned directors, attest the correctness of this Report of Conand correct in the set of my (support cashier)</li> </ul>	3 (j) (sum of items 28.a. & 2 deferred pursuant to e: through participations d by not less than three direc ndition has been prepared in bindition and declare that it has i instructions and is true and DIRECTOR	8.b)	9 465 28.0 28.0 28.0 28.0 28.0 28.0 28.0 28.0 28.0 28.0 28.0 28.0 28.0 105 568 29. MEN 1.a. 1.b. (s) signing the report. instructions and is the April 12, 199 ONE NO. -3672 nd to the best of our DRECIOR
<ul> <li>28. a. Total equity capital (sum of items 23 through 27)</li> <li>b. Losses deferred pursuant to 12 U.S.C. 1823 (j)</li> <li>c. Total equity capital and losses deferred pursuant to 12 U.S.C. 182</li> <li>29. Total liabilities, limited – life preferred stock, equity capital, and losses 12 U.S.C. 1823 (j) (sum of items 21, 22, and 28.c)</li> <li>MEMORANDA: Amounts outstanding as of Report of Condition dat</li> <li>a. Standby letters of credit. Total</li> <li>b. Amount of Standby letters of credit in memo 1.a. conveyed to others</li> <li>NOTE: This report must be signed by an authorized officer(s) and atteste</li> <li>IWe, the undersigned officer(s), do hereby declare that this Report of Condition dat</li> <li>SIGNATURE OF OFFICER(S) AUTHORIZED TO SIGN REPORT</li> <li>Jeanette M. Easterling, Cashier</li> <li>We, the undersigned directors, attest the correctness of this Report of Conditioned at the signed by an authorized of the directors.</li> </ul>	3 (j) (sum of items 28.a. & 2 deferred pursuant to e: through participations d by not less than three direc ndition has been prepared in bindition and declare that it has i instructions and is true and DIRECTOR	8.b)	9 465 28.0 28.0 28.0 28.0 28.0 28.0 28.0 28.0 28.0 28.0 28.0 28.0 28.0 28.0 28.0 28.0 28.0 28.0 29.0 MEN 1.3 1.3 1.3 1.3 1.3 1.3 1.3 1.3
28. a. Total equity capital (sum of items 23 through 27)         b. Losses deferred pursuant to 12 U.S.C. 1823 (j)         c. Total equity capital and losses deferred pursuant to 12 U.S.C. 1823 (j)         c. Total equity capital and losses deferred pursuant to 12 U.S.C. 1823 (j)         c. Total iabilities, limited – life preferred stock, equity capital, and losses 12 U.S.C. 1823 (j) (sum of items 21, 22, and 28.c)         MEMORANDA: Amounts outstanding as of Report of Condition dat         1. a. Standby letters of credit. Total         1. b.Amount of Standby letters of credit in memo 1.a. conveyed to others         NOTE: This report must be signed by an authorized officer(s) and attester         IWe, the undersigned officer(s), do hereby declare that this Report of Conand correct to the best of my (our) knowledge and belief.         SIGNATURE OF OFFICER(S) AUTHORIZED TO SIGN REPORT         Jeanette M. Easterling, Cashier         We, the undersigned directors, attest the correctness of this Report of Cok         Knowledge and belief and has been prepared in conformance with officia         SIGNATURE OF OFRECTOR       III         Method belief and has been prepared in conformance with officia         SIGNATURE OF OFRECTOR       Signature         Method belief and has been prepared in conformance with officia         SIGNATURE OF OFRECTOR       Signature         Method belief and has been prepared in conformance with officia         Signature <td>3 (j) (sum of items 28.a. &amp; 2 deferred pursuant to e: through participations d by not less than three direct ndition has been prepared in bindition and declare that it has instructions and is true and DIRECTOR DURLAN County of th day of</td> <td>8.b)</td> <td>9 465 28.0 29.0 MEN 1.33 1.a. 1.b. 29.0 MEN 29.0 1.5 1.5 29.0 MEN 29.0 1.5 1.5 29.0 MEN 29.0 1.5 1.5 29.0 MEN 29.0 1.5 29.0 1.5 29.0 1.5 29.0 1.5 29.0 1.5 29.0 1.5 29.0 1.5 29.0 1.5 29.0 1.5 29.0 1.5 29.0 1.5 29.0 1.5 29.0 1.5 29.0 1.5 29.0 1.5 29.0 1.5 29.0 1.5 29.0 1.5 29.0 20.0</td>	3 (j) (sum of items 28.a. & 2 deferred pursuant to e: through participations d by not less than three direct ndition has been prepared in bindition and declare that it has instructions and is true and DIRECTOR DURLAN County of th day of	8.b)	9 465 28.0 29.0 MEN 1.33 1.a. 1.b. 29.0 MEN 29.0 1.5 1.5 29.0 MEN 29.0 1.5 1.5 29.0 MEN 29.0 1.5 1.5 29.0 MEN 29.0 1.5 29.0 1.5 29.0 1.5 29.0 1.5 29.0 1.5 29.0 1.5 29.0 1.5 29.0 1.5 29.0 1.5 29.0 1.5 29.0 1.5 29.0 1.5 29.0 1.5 29.0 1.5 29.0 1.5 29.0 1.5 29.0 1.5 29.0 1.5 29.0 20.0
8. a. Total equity capital (sum of items 23 through 27) b. Losses deferred pursuant to 12 U.S.C. 1823 (j) c. Total equity capital and losses deferred pursuant to 12 U.S.C. 182 9. Total liabilities, limited – life preferred stock, equity capital, and losses 12 U.S.C. 1823 (j) (sum of items 21, 22, and 28.c) MEMORANDA: Amounts outstanding as of Report of Condition dat a. Standby letters of credit. Total b.Amount of Standby letters of credit in memo 1.a. conveyed to others NOTE: This report must be signed by an authorized officer(s) and attested We, the undersigned officer(s), do hereby declare that this Report of Con- and correct to the best of my (our) knowledge and belief. SIGNATURE OF OFFICER(S) AUTHORIZED TO SIGN REPORT Jeanette M. Easterling, Cashier Ne, the undersigned directors, attest the correctness of this Report of Con- consoledge and belief and has been prepared in conformance with official SIGNATURE OF OFFICER(S) MUTHORIZED TO SIGN REPORT Jeanette M. Easterling, Cashier Ne, the undersigned directors, attest the correctness of this Report of Con- signature of Diffectors, attest the correctness of this Report of Con- signature of Diffectors, attest the correctness of this Report of Con- signature of Diffectors attest the correctness of this Report of Con- conveledge and belief and has been prepared in conformance with official SIGNATURE OF DIFFECTOR SIGNATURE OF DIFFE	3 (j) (sum of items 28.a. & 2 deferred pursuant to e: through participations d by not less than three direct ndition has been prepared in bindition and declare that it has instructions and is true and DIRECTOR DURLAN County of th day of	8.b)	9 465 28.0 29.0 MEN 1.33 1.a. 1.a. 1.b. 29.0 MEN 29.0 29.0 MEN 29.0 20

### Vitamins, Minerals & Your Health

#### Parkinson's Disease And Vitamin B-6

Does vitamin B-6 cause Parkinson's disease or make it worse? ly father has Parkinson's and was told by his physician to take a multiple vitamin supplement that contains no B-6.

Vitamin B-6, which also is known as pyridoxine, does not Cause Parkinson's disease, and the Mamin does not worsen the condi-10n. However, B-6 can reduce the therapeutic effect of levodopa, a medicine frequently used to treat Parkinson's disease. Because your ather has this condition and was <sup>lold</sup> by his physician to avoid B-6, we assume that he is taking levodopa.

Levodopa, or L-dopa as it is sometimes called, can be inactivated in the intestine by the B-6 present in some multiple vitamin upplements. Therefore, L-dopa and B-6 should not be taken at the same time. However, inactivation does not occur with all medicines that contain L-dopa. If you have specific questions, ask your pharmacist or physician.

It has been shown that many lder people do not obtain sufficient B-6 in their diets. And research studies have demonstrated that this vitamin boosts immunity the elderly. Because of this mmune response "boost," B-6 someday may be found to be beneicial in care of persons with AIDS and certain types of cancer.

For A Complete Selection **Of Vitamins Visit:** 

Curtis Drugs

Elm Shopping Center 619 Hwy. 25 South luka, MS 38852

I will convey only such title as is vested in me as Trustee. WITNESS my signature, this 16th day of April, 1991.

Is/ J. Barry Finch Trustee A-18-25-M-2-9-chg

## Legal Notice

Notice is hereby given that the Board of Supervisors of Tishomingo County, Mississippi, will at the Tishomingo County Court Building in the City of luka, Mississippi, at 10:00 o'clock A.M. on the April 26, 1991, received bids to construct a bridge on Road No. 116 in Tishomingo county.

The Bridge location is in the Northwest Quarter of Section 22, Township 5 South, Range 10 East, over a

branch of Kings Creek. Alternate Bids will be received as

Alternate One New Precast Concrete Alternate Two Used Precast Concrete Alternate Three New Creosote

**Treated Timber** to plans and specifications on file with the Clerk According of said Board. Sealed bids should be filed with the Clerk of this Board on or before such time. The Board reserves the right to reject any and all bids and to waive informalities.

Done by unanimous vote of the Board of Supervisors of Tishomingo County, Mississippi, this the 8th day

of April, 1991. D. W. McKee President Hayden Ables, Clerk A-11-18-25-C

## IN TODAY'S REAL ESTATE MARKET, SMART INVESTORS DON'T DEPEND ON INSTINCT, THEY DEPEND ON US.

Finding an appropriate real estate investment takes knowledge and experience.

Call us. We offer trained professionals ready to analyze the market for the smartest opportunities available and a network of investment real estate listings. If you're looking for reliable investment advice, rely on us.

Century Judy Parsons Real Estate 1719 W. Quitman Iuka, Mississippi 38852 601-423-5001 ©1991 <sup>®</sup> and <sup>™</sup> Century 21 Real Estate Corporation Equal Housing Opportunity. INDEPENDENTLY OWNED AND OPERATED. Page 18 Thursday, April 18, 1991





Page 20 thursday, April 18, 1991

Tishomingo County News - Vidette - Belmont News

CLASSIED A UTILITY COMPANY JOBS. Star **READ BOOKS** 

\$130.64 MONTHLY PAYMENT .. New 1991, 3 bedroom delivery and set up \$885.40 down 12.75 A.P.R. \$10,999.00 Best Home Center, Hwy. 45 S. Jackson, TN 38301 Phone 422-2825. S-13-TFN-chg

HOUSE CLEANING...If you want it cleaned, call Karen Green House Cleaning. Rates: \$25.00 and up per week. References available. Call 423-J-24-Tfn-C 2803. Prime Location · GRAVEL LOT · Approximately 7 acres, facing new 4lane hwy. 72, west of luka. Septic tank, utilities available. Call 901 278-D-13-TFN-C 7260.

**RESTAURANT FRANCHISE** 

Huddle House, a successful 27 year old exciting restaurant chain, is now franchising in this area. We now have five types of exciting building options. We have successful Franchise "Walks Of owners from all Life". For information please call Sandra Law 1-800-476-4833, Huddle A-11-18-25-M-2-9-16-C House, Inc.

R

\$32,500.00

Island, \$37,000,00

\$325.00 per month



1991 2 bedroom, \$137.00 month. FREE SET-UP AND DELIVERY. WINDHAM'MOBILE HOMES, INC. CORINTH, MS (601)287-6991. D-6-TFN-C

1990 4 Bedroom Doublewide, \$214.00 month. FREE SET-UP AND DELIVERY. WINDHAM'S MOBILE HOMES, INC. CORINTH, MS (601) D-6-TFN-C 287-6991.

Masonite Bedroom 1990 3 Singlewide, \$176.00 month. free setup and delivery. windham'S MOBILE HOMES, INC. CORINTH, MS (601) D-6-TFN-2C 287-6991.

FOR RENT- Lakeview Cabin, 2 Br. furnished. Mobile Home, furnished. (901) 925-9173 & 925-5516. M-14-tfn-C

HAA

FLASHING ARROW SIGNS ... Sale. Lease-purchase. Rent. Call Booneville collect at (601)728-5460. Deliver. A-30-tfn-C

FOR RENT...Trailers, Kitchenette Apartments, Trailer Lots, Camper hook-up. Casabella Trailer Park Coleman Park Road. Phone 423-2936. A-3-tfn-C

#### BRASS BEDS

With firm Orthopedic mattress set and frame. New, never used, still in plastic. Cost \$1200.00. Sell \$350.00 cash. Call 438-7532. A-16-TFN

LIKE NEW 26x48 Dbl. wide, 3 Br, 2Ba, \$18,900.

24x52 totally reconditioned, 3 Br, 2 Ba, \$11,900. Several homes under \$7,000 Shoals Home Center 1 mile F-12-Tfn-C east on 72, 383-0808. FOR SALE ... 16 ft. Bass boat W/55HP

Evinrude, depth finder and foot controled trolling motor \$2,500. 423-6999. F-7-tfn-C

FOR SALE ... 1981 Delta 88 Olds, Good A-18-P Motor, 423-2437.

LAND FOR SALE - 75 acres with gravel pit. Ph. 454-9325. A-18-chg

SUPER ACTION-Load from III. and partial estate. Fri., April 19, 7:00 p.m. Walnut table, six chairs, china cabinet, and buffet. Chest, end tables, odd chairs, & other furniture. glassware, Hull. Collectable Roseville, Depression, & other. Table saw, drill press, cutting torch set, other tools, camping equipment, box deals & more. D & J Auction, Hwy. 72 A-18-chg E., Corinth, MS.

FOR RENT...Lakeview cabins, 2 Br, furnished and Mobile Home, furnished. Call 423-3559 or (901)925-A-4-TEN-C 5516.

**Upholstering Center** Wallace E. Anglin - Owner Quality Fabrics To Choose From Free Pick-Up & Delivery All Work Guaranteed Hwy 25 South - luka, MS Ph. 423-3843

M-21-Tfn-C

423-5001

luka, Mississippi 38852

1719 W. Quitman P.O. Box 822

(601)423-5001



46 acre land tract near Allsboro, AL. \$18,500

80 acre land tract on Farmington Rd. \$35,000

3.48 acre lot with private boat ramp near Riverton, AL \$70,000

2 bedroom enclosed mobile home with hot tub, gargage, storage, large lot, and city water and sewer. \$35,500

5 bedroom, 5 bath home on 42 wooded acres near Fulton, MS \$250,000 PAUL O. BEARD, JR., Owner/Broker DONALD W. COWELL, Realtor Associate Nancy Beard, Broker



JUDY PARSONS REAL ESTATE

40 acres inside city with lots of road frontage-great for development \$4,000 per acre.

\$40,000/yr! and TV Scripts. Fill out simple "like/don't like" form. EASY! Fun, relaxing at home, beach, vacations. Guaranteed paycheck. FREE 24 Hour Recording 801-379-2925 Copyright #ME609B. A-11 Thru M-30-P

PASSPORT I.D. PHOTOGRAPHS Color, ready in 5 minutes PHOTOGRAPHY BY CHARLES 107 Front St. - Iuka, MS. Phone - 423-3359

WANTED - Yards to mow in Bur-

nsville or luka. Call 427-8356 or 423-

FOR SALE: ALMOST NEW, COM-

MERCIAL BUILDING, with over

12,000 sq. ft. situated on 3 acres in

IUKA INDUSTRIAL PARK. For

details call Ables Real Estate 423-

OFFICE SPACE FOR LEASE

Yellow Creek area. Aerospace

business center of luka. Office

available with secretary, common

lobby, parking, use of office

equipment and utilities. These are

just a few of the amenities. Call

M-21-28-A-4-11-C

2559.

2537.

423-1745.

M-7-tfn-C


A-18-pd

.C

\$7.80/hr, your area. Men and Women s7.80m, year experience necessary For information, call 1-900-446-474 ext. 4734. 6 a.m. - 8 p.m. - 7 days \$12.95 fee. A-11-18-25-P

2 bedroom older home, downtown Burnsville. Shown by appointment \$30,000 Ray Sartor Realty (601)837 A-11-18-25-2-0 3087.

FOR RENT - 2 bedroom trailer. Cal 427-9717. A-18-cho



Disking & Box Blading **Tractor Work** M-28-A-4-11-18-25-C

# FOR SALE

Country home located on 50 acres of land, 2 acres can go with house, large front porch, patio, garage, 2 bedroom. 2 bath, sunken family room, large living room, central H/A fireplace with Buck Stove, located 21/2 miles north of luka on Harmony Road. Price for quick sale.

Call 423-6935

# **MOORE'S BODY SHOP**& WRECKER SERVICE

**24 Hour Wrecker Service** 24 Hour · Phone 423-5130

Insurance Claims Welcome - Free Estimates Expert Glass Replacement - Expert Body Repair 'Day or Nite, We Do It Right" No Hill Too Steep, No Ditch Too Deep, You Call, We Haul!

31/2 acres, Mill Creek - \$12,000.00 .75 ac. Pleasant Hill Road - \$4,500.00 Roger Kennedy - Owner/Broker - 454-7685

**Superior Properties** 

**Real Estate** 

"The home warranty specialists"

423-9015 New Listing - This adorable 3 B.R., 2 Bath, 3 year old home has over 1400 sq.

New Listing . This 3 B.R. 11/2 Bath brick home has over 1300 sq. ft., full

basement, large kitchen with lots of cabinets, built-ins and much more!

New Listing · Brand new! 3 B.R. 2 Baths, central H&A, built-ins, double

Quality throughout this 3 B.R. 2 Bath brick home loaded with extras! This

This home is getting rave reviews! 3 or 4 B.R. 2 Bath, central H&A, Double garage, deck, 400 sq. ft. bonus room, and a beautifully landscaped yard!

Need some room? This one has plenty! Over 4100 sq. ft. 4 B.R. 3 Baths, cen-

Nice and cozy describes this 3 year old 2 B.R. waterview cabin at Goat

For rent- Extra nice 2 B.R. apts. just off beautiful Mineral Springs Park.

119 E. Eastport St.

ft. and the owner is throwing in a new refrigerator. Only \$35,000.00

garage, brick & vinyl, with over 1500 sq. ft. \$59,500.00

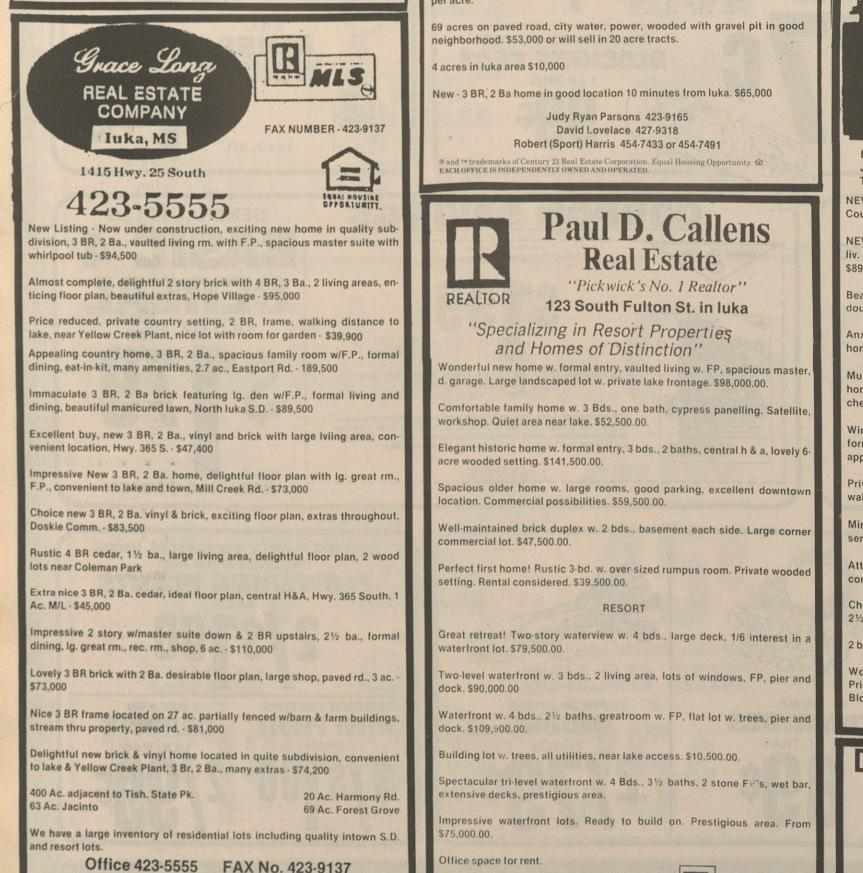
\$69,500.00 1 year buyers warranty included.

one is a must see! \$55,000.00 1 year buyers warranty included.

tral H&A, nice shop, and 5 acres of beautiful land! \$125,000.00

121/2 ac. on Turnpike Mtn. road. Beautiful! \$18,500.00

Else Durham · Marketing Consultant/Realtor Associate - 423-6833



FAX No. 423-9137

Judy Walker RA 423-3047

Cheryl Clark RA 423-6704

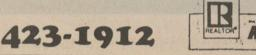
Deborah Ham RA 423-2061

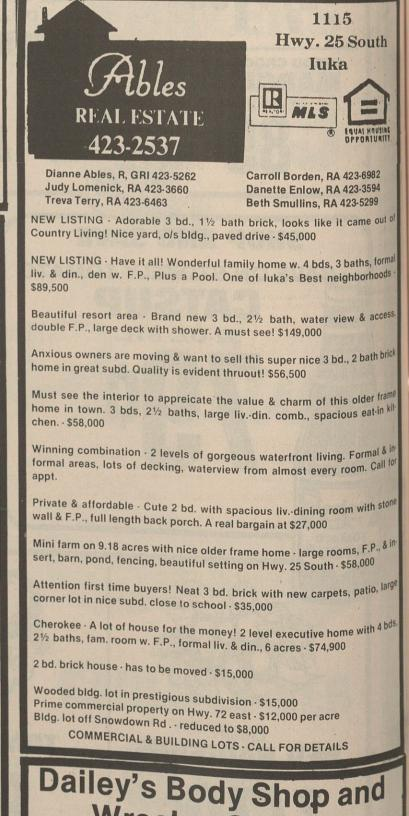
Grace Long, R, GRI, CREA 423-6584

Billy Godwin R, GRI 423-6959

Wanda Cummings RA 423:5833

Office space for rent.





Wrecker Service **BURNSVILLE, MISSISSIPPI** PHONE: Day 427-9234 or Night 427-8449 Expert Body Work - 24 Hour Service BURNSVILLE

WANT TO BUY...Used and Antique Milure, Glassware, Stoneware, aning out houses, attic and out dings. Buy most anything. Please Hill Top Flea Market, 423-9153. F-8-tfn-C

VANTED TO BUY USED FURNITURE & ANTIQUE FURNITURE glassware. We buy just about hing. Cleaning your house or atout, give us a call. CAPPLEMAN'S MIQUES. Phone 423-9962 night, 123-6836. S-17-tfn-C

spool SERGERS ... Choose from Baby Lock, Brothers, and hers. Trade in sergers. 10 or 12 to 10056 from. Your choice, only 10.00 while supplies last. MEEKS WING CENTER, 305 Cass Street, printh, MS. Next to Hancock rabrics. (601)287-2345. A-16-TFN-C

#### for All Your Backhoe &

**Dozer Work Call Ron Terry** 136463 anytime. We also do trenhing water and gas lines, and licenadio do septic tanks. J-19-TFN-C

INCLAIMED ... New 3 spool, 4 spool. nd 5 spool sergers, that roll hem, flat ock and more, starting at \$275.00 or 120.00 per month. Call 287-6270. grooks Sewing and Vacuum Hwy 72 ast, Corinth, Ms. M-21-Tfn-C

"We Finance Anybody" Ole Crazy Ed McKinney Used Cars. 703 Tate, Corinth. 286-6944. M-28-TFN-C

MMEDIATE RELEASE...Unsecured personal loans to 50K, bad credit OK. licensed and bonded. 1-800-940-Yess A-4-11-18-25-C

FOR SALE ... 1988 Coleman Pop-Up Camper. See Peanut at McNatt Ford or call 423-3681, ask for Peanut. M-28-TFN-C

Panoramic view 2200 sq. ft. cabin on Bear Creek. 4 Bd, 2 Baths, living nom/fireplace, family room, central HA, Dock, \$155,000.00. Call (901) 755-A-4-TFN-C 9311. CHEAP! FBI/U.S. SEIZED

84 VW \$50 **17 MERCEDES** \$200 **MERCEDES** \$100 **MUSTANG** \$50 Choose from thousands starting \$25 FREE 24 Hour Recording Reveals Details 801-379-2929 Copyright IMJ609C U.S. HOTLINE copyright. A-11-18-25-M-2-9-16-23-30-P



FOR SALE ... 14x48' house trailer, used 5 months. Excellent Condition, like new. 423-2573. F-28-tfn-C

SHOALS HOME CENTER USED HOMES 12x64, 3 BR, \$3,750.00 12x60, 2 BR, nice \$5,995.00 14x65, 3 BR, \$6,995.00 14x60, \$500 down, \$134 per mo. 1990 28x52, 3 BR, 2 Ba, \$19,900.00 Shoals Home Center - 1 Mile East on Hwy. 20 - (205)383-0808 M-14-tfn-chg

Store your furniture, car, motorcycle, jetski in a safe, dry unit-A-1 MINI STORAGE. Call 423-5001 day or 423-9165 nights. 1719 W. Quitman St., A-4-TFN-C

REWARD OFFERED LOST...big white cat, between Airport Road and Indian Creek Road. \$50.00 Reward. 423-9399. A-4-11-18-25-C

HOUSE PLANS ... Designed, Drawn, and Decorated to your specification. 837-1154 office, 837-7750 home. M-21-28-A-4-11-18-25-C

Small Farm For Sale: 77 acres 5 miles south of luka near Woodall Mountain. No house call 1-844-8019 8 a.m. to 4 p.m. After 5 p.m. call 1-566-2963. M-28-A-4-11-18-C

HOUSE FOR SALE ... 4 bedroom, 3 bath including TV tower, antenna, rotary, booster, office building with electricity and water, metal storage building and Ashley wood heater. 2.3 acres, Harmony Road, luka \$45,000. For information call (901) 689-5385. EOW-TFN-C

FOR RENT OR LEASE ... with purchase to buy open. Beautiful colonial 5 bedroom, 3 bath, basement, partly furnished, located on 4 acres beautiful landscaped lot in Selmer, Tn., 40 minutes from Yellow creek Port. Recently re-decorated two fireplaces. Call 901-645-7759 weekends, 901-942-7272 weekdays. \$850.00 per month. A-11-TFN-C

**B & B Fence & Const.** 

Corinth, MS 38834

• quality material • free estimates

Sale of the second seco

Beeper No.

• all types:

• chain link

dog kennel

**Robert Bright** 

repair service

privacy

parts

wood · split rail

farm · barb · field fence

Would like to set with elderly or sick at home or hospital. References furnished, very reasonable. Ph. 427-8374. A-11-18-C

Fast and Confidential on secured personal and business loans, \$1K to \$40K, we can help. Licensed and bonded. 80J-833-7834. A-18-25-M-2-9-C FOR RENT...Small 2 Br. Cottage, Partly furnished, in good location, Burnsville. Call 427-9243 A-18-C

FOR SALE ... 2 Br, 1 Ba house, on corner lot in town. Hardwood floors, extra insulation, \$25,000.00 Stove and refrigerator included. 423-3245 or 423-5207. A-18-TFN-C

BUILDING FOR RENT .... Approximately 2,200 sq. ft., across from luka Guaranty Bank. Call 423-3300.

A-18-25-M-2-C

"PART TIME " Dept. Store Merchandisers needed. Must live within 15 miles of luka. Work your own daytime hours, no weekends. Car needed, no exp. nec. Send name, address and phone number to: ICC, 559 P.O. Box 23, So. Hackensack, NJ 07606. A-18-P HOUSE FOR SALE ... Small furnished house between NASA and luka on 3/4 Acre, 1/2 mile from Indian Creek. \$19,500, includes nice Ski boat. Contact Jerry, 901-276-5512, 901-762-8850.

#### A-18-25-M-2-9-C

FOR SALE 109 acres wooded pasture land fenced with three lakes, \$700.00 per acre Hwy 365 South, 20 miles from NASA. 462-7612. A-18-TFN-C

BABY SITTER NEEDED. Mature responsible person to watch my children after school and on Saturday. Coleman Park Road. References needed. If interested call 423-9107 or 423-2936. A-18-C

HELP WANTED...Housekeeping and child care in Cherokee Area, 3 day a week. References and experience required. 205-359-6800. A-18-C



#### \$399.00 BANK RE-PO's-2 bedroom, 3 bedroom and doublewides. Best Home Center, Hwy. 45 S., Jackson, TN 38301 Phone 422-2825.

S-13-TFN-chg HELP WANTED

TISHOMINGO LIBRARIAN

Position open May 1, 1991, for Tishomingo Librarian, 20 hours per week. Applicants must have high school diploma, be energetic, creative, capable of self-direction, and have knowledge of library. resources; must be able to meet the public easily and deal effectively with all age groups, pre-school through senior citizens. Good communication skills, both written and verbal, are essential. Must be resident of Tishomingo County. Applications available at the Tishomingo, Belmont or luka Libraries or the Headquarters Library in Corinth. Mail completed application to Northeast Regional Library, 1023 Fillmore Street, Corinth, MS 38834. Applications accepted through April 22, 1991. Equal Opportunity Employer. A-11-18-chg

FOR RENT...2 Br. Apartment, in town, also 2 Br. House on Coleman Park Rd. A-18-24-M-2-C 423-6974.

FOR SALE--3 bedroom house in city limits, greatroom w/F.P., large front porch, burglar alarm system, 22x24 garage, 14x18 wood deck, 12x14 whirlpool bath, oak kitchen cabinets, lots of fans. 423-5816 or 423-6789. A-18-cha

HOUSE FOR SALE-Near school, in

Red Bay, 3 BR, 2 Ba, 2 car garage, 2 utilities. 205-356-8431, after 6:00 p.m. A-18-25-Pd

HOUSE FOR SALE -- Western cedar, 3 bedroom, 2 bath, applianes, chain link fence, satellite, 11/2 miles north of Tishomingo. Ph. 438-7475. A-18-chg

**IRISH BULBS FOR SALE -- All colors,** 25 for \$8.00 or 50 for \$15.00. 205-332-4727.

A-11-18-25-M-2-chg

YARD SALE -- 1 mile east of luka, old hwy. 72, several families, some good stuff, some junk. Come and see. Fri. & Sat., April 19 - 20. The home of Melvin Clark. Canceled if rain. A-18-pd



YARD SALE --- Everything will go! Baby crib, walker, baby carrier/car seat, good little girl's and toddler boy's clothes and shoes, toys, mason jars, table, mens' and womens' clothes, Browning Mark III base station, and a saddle. Saturday, April 20 at the Corner Store, junction of Eastport and Snowdown Roads, 8 A-18-C a.m.

YARD SALE...Saturday, April 20, 1991 at the home of Troy South on Hwy. 25 North. Go past Spur Station and take 1st right at the dumpters. DMC Thread 6 for a \$1.00, pictures, clothes, and many items to choose from. Sale will begin at 8:00 a.m. Cancel if rain. A-18-C

BIG YARD SALE ... Friday April 19th and Saturday 20th, 71/2 miles E. from Hwy 25 and 30 intersection at the home of Danny Goza in the Mingo Community behind Forest Grove Church. Bedspreads, curtains, home interiors, upholstery material, dinette table, air rifle (new), garden tiller, lots of misc. items and good clothes. Follow signs and in case of rain cancelled to following weekend. A-18-C

Southern Services Pest Control Spring Pest Control Professionals 423 - 9133

**NEED AUTO INSURANCE?** Has your Auto Insurance been cancelled because of accidents, DUI or other violations. SR22 filing no charge. Competive rates. You may pay monthly, quarterly, semiannually, or annually. Robinson Insurance Agency Main St., Belmont, 454-3304 or Main St., Tishomingo 438-7340. M-21-M9-C

Thursday, April 18, 1991 Page 21

everything must go.

YARD SALE-Independent Square, home of Jimmy Norman. Saturday only. 8 a.m. until. Rain or shine.

A-18-Pd

A-18-P

#### VACATION PROPERTY **CAN OFFER** MANY HAPPY RETURNS.

People who visit often wish they could live here. Though that may be impractical for most, having vacation property here is the perfect alternative.

Call us. We'll show you a wonderful selection of properties from which to choose.

Century 21

Judy Parsons Real Estate 1719 W. Quitman Iuka, Mississippi 38852 601-423-5001

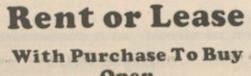
© 1991 © and ~ Century 21 Real Estate Corporation Equal Housing Opportunity. © INDEPENDENTLY OWNED AND OPERATED.

Custom Framing and Matting at its Best By Jo Ann Thorn Located in Unclaimed **Furniture Sales** In The Elm Shopping Center luka, MS

423-6809

WANTED DIESEL ENGINE MECHANIC

Champion, Inc. is now accepting applications for Diesel Engine Mechanic. Must have good mechanical background, and be able to drive ten-wheel trucks. Valid drivers license required. Subject to NASA/ASRM project employee requirements. Apply through the Mississippi State Employment Office, luka, Mississippi. Champion, Inc. is an Equl Employment Opportunity/Affirmative Action Employer.



#### **County Agents News**

FORAGES AND CORN

After this winter, many Mississippi cattle producers agree that the shortage of good feed has been the problem with getting cattle through the winter. Many of them have been short on hay. Also, cool season grazing crops have had some problems

HAY AND COOL SEASON FORAGES - Experience and research have shown that home-grown feed on most cattle operations is the most economical way of supplying the feed needs of cattle. I will agree that cattle producers sometimes may be able to purchase hay about as cheap as it can be grown. However, as with this winter, purchasing locally grown hay is not always dependable. Most cattle

producers count on growing their own hay. This allows better control over supply and quality. Then if you are short on supply, you may need to purchase additional hay.

Many Mississippi cattle producers were short on hay this winter due to dry growing conditions from mid-July until winter in 1990. Some of them have had to scrap to get their cattle through the winter.

Following this shortage, many cattle producers are asking for a quick fix for some grazing and hay. If this applies to you and you have cool season grazing, you may need to apply additional fertilizer for additional growth. As temperatures warm in March and April, ryegrass and fescue will make much growth not needed for grazing should be set aside and harvested for hay to insure against a

short hay crop from summer forages. In some locations this was the most and best hay some; producers had going into the winter 1990.

Another suggestion is to get an early start on getting the most from your summer grasses such as bahiagrass and bermudagrass. For these and also your cool season grasses use some 2,4-D or Weedmaster (2,4-D plus Banvel) and get the weeds out. Then fertilize to get good early grazing and/or hay. Remember, with bermudagrass, the first cut of hay in the spring should be your best cut. With bermudagrass and bahiagrass you have time throughout the summer to fertilze and harvest for additional hay. CORN · Planting should get into full swing this month. Early planted corn generally outyields later-planted corn. Adequate plant

dation, Inc. will hold its annual meeting at the Rutledge-Salem populations are necessary for top yields. Without irrigation, 16,000 to Methodist Church at 10:00 a.m., May 4th, 1991 for the purpose of electing 18,000 plants per acre are adequate officers if needed and to take care of

for most fields. In fields where soils are deep and have a good moisture relationship, 20,000 to 22,000 plants per acre may be needed to optimize yields. If corn is irrigated, 26,000 to 28,000 plants per acre will be necessary. Plant 20 percent more seed per acre than plants needed per acre where soils are cool (50 to 60 degreesF).

Corn variety trials information is available at county Extension offices for growers who need it.

Notice

To all concerned citizens with friends and relatives buried at Cemetery. The Rutledge-Salem Foun. Cemetery Rutledge-Salem

Tishomingo County News - Vidette - Belmont News

business deemed

Harris Rutherford, Pres.

Thank You,

All concerned citizens are urged to

attend. Anyone wishing to make

donations should make checks

payable to Rutledge-Salem Cemetery

Fund and mail to Mrs. Edith Cox, Rt.

1, Box 520, luka, MS 38852 or deposit

Singing at Hubbard Salem Satur-

day, April 20, at 7 o'clock. All singers

other

in luka Guaranty Bank.

and piano players invited.

Singing

any

necessary.

# Public Notice

Midway Pleasant Hill Water Association Patrons

Effective immediately, any damage done to property belonging to Midway Pleasant Hill Association by acts of vandalism other acts such as running over me boxes, breaking meters, cutting line etc. or anything that prevents meters from operating proper and/or being read properly will resu in the following: Any such repain needed to repair the damage will charged to the Patron's water bill payment.

> /S/ Board of Directo Midway Pleasant H Water Associat

